

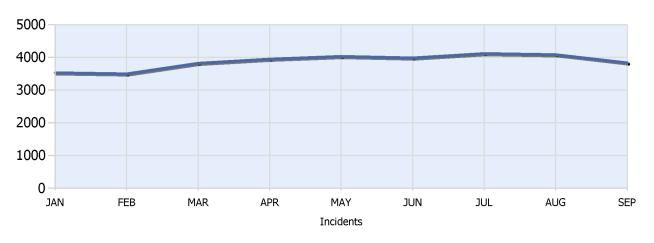




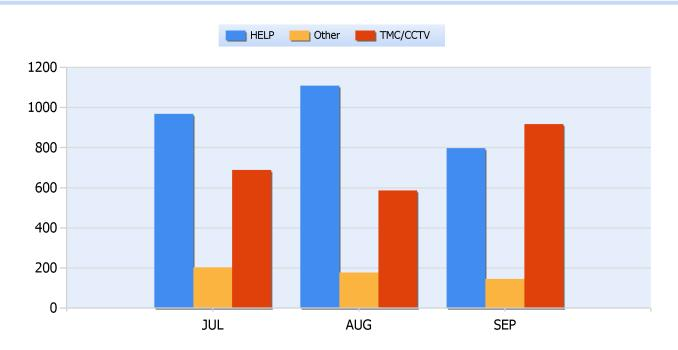
Total Incidents Managed This Quarter: 12037

# **Incidents Managed YTD**

#### Total Incidents Managed YTD - 34857



## **Incidents By Detection Source**





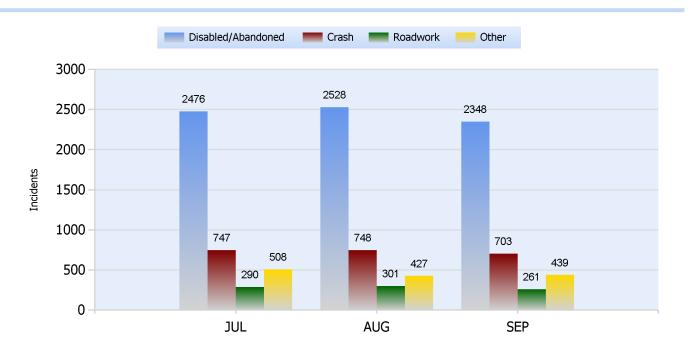




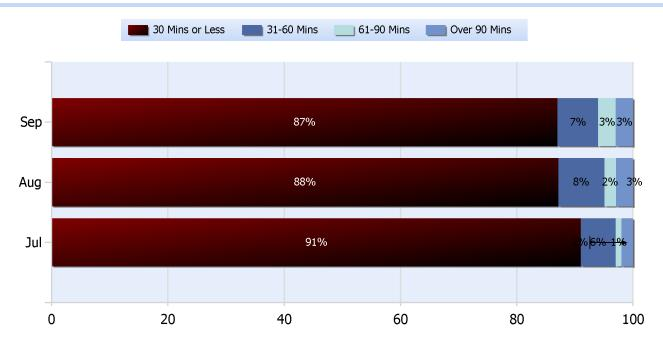


Total Incidents Managed This Quarter: 12037

## **Total Roadway Incidents**



# Lane Blockage Clearance Times Overall





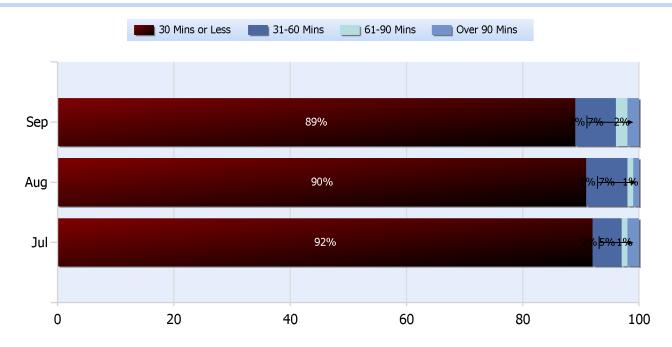






Total Incidents Managed This Quarter: 12037

# Lane Blockage Clearance Times Urban





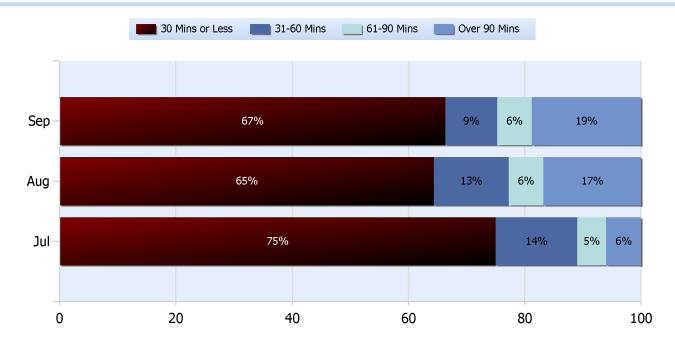






Total Incidents Managed This Quarter: 12037

## Lane Blockage Clearance Times Rural





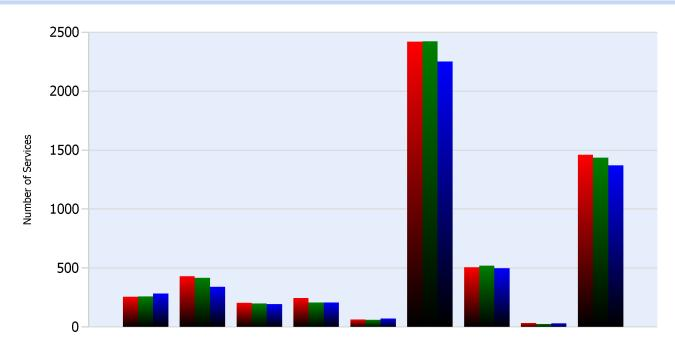






Total Incidents Managed This Quarter: 12037

# **HELP Services Provided**



Month	Debris	Tire	Fuel	Mech	Jump	Traffic Ctrl	Tag	No Service	Other	
JUL	256	432	204	247	65	2420	508	34	1460	
AUG	259	416	200	208	60	2422	520	25	1437	
SEP	283	342	194	209	71	2251	499	31	1371	

# **DMS Usage**

	Jul	Aug	Sep	Quarter
Average % ON Time	36.6	41.5	40.5	39.5
Average Post Time	5.5	5.2	4.2	4.9
Avg Messages Per Sign	96.7	86.3	83.6	88.9
Total Messages Posted	7638	6820	6606	21064









Total Incidents Managed This Quarter: 12037

# **Events Affecting Traffic This Quarter:**

• July 8, 2019 Inc #346389 – 06:53-12:46 SR 155n mile marker 9.4 closed due to an overturned garbage truck with debris across all lanes.

• July 18, 2019 Inc #347730 – 05:31-10:42 65s mile marker 87.8 one lane traffic due to a tractor trailer fire with hazmat.

• August 17, 2019 Inc #351818 – 03:10-1:35 40w mile marker 171 closed due to an overturned tractor trailer carrying 18k of miscellaneous cargo.

• August 24, 2019 Inc #352791 – 09:38-6:56 40e mile marker 167 closed due to an overturned tractor trailer fully engulfed involving 2 fatalities.

• September 23, 2019 Inc #356677 – 10:13-6:31 40w mile marker 157 closed due to an overturned tractor trailer hung on the guard rail.

• September 27, 2019 Inc #357244 – 09:00-3:19 65s mile marker 57 closed due to an injury crash with critical injuries and hazmat.

Roadway	Incident Count	Incident %
I-24	705	27.3
I-40	805	31.2
I-440	252	9.8
I-65	624	24.2
SR155	181	7
SR6	12	0.5

#### **Travel Lane Blockage Events:**

