Welcome to the webinar! We'll begin shortly.



I-40/81 Multimodal Corridor Study

Round 2 Virtual Public Meetings



I-40/81 Multimodal Corridor Study

Round 2 Virtual Public Meetings

TODAY'S AGENDA

40 81 CORRIDOR STUDY

- Study Purpose
- Types of Needs Identified on I-40 and I-81
- Recommended Solutions
- Discussion / Questions







STUDY PURPOSE



WHAT THIS STUDY IS:

✓ A 20-year, phased set of recommended transportation improvements for the I-40 and I-81 corridors

PURPOSE:

- ✓ Guidance for decision-makers regarding future projects
- Promote coordination with stakeholders on the future of this corridor

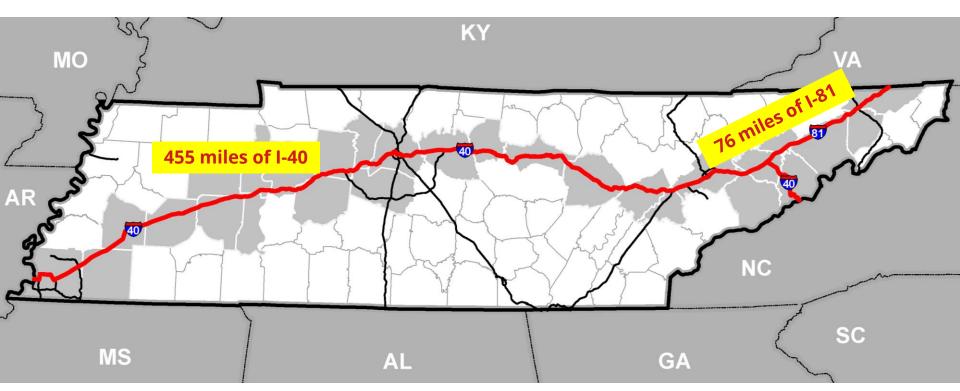






CORRIDOR STUDY AREA





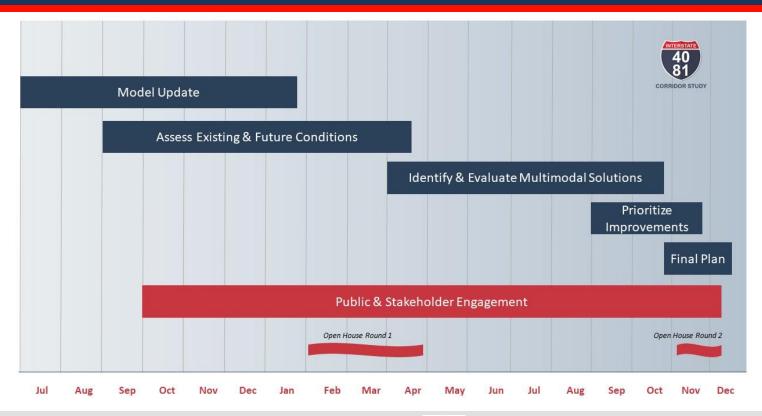






STUDY TIMELINE











RECOMMENDED SOLUTION TYPES



Highway Expansion

Safety

Transportation Systems Management & Operations

Freight

Transit







I-40/81 PROJECTS IN THE IMPROVE ACT

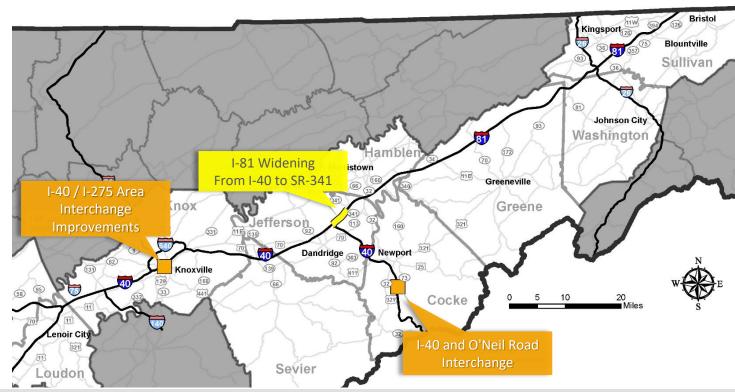


I-40:

- Downtown Knoxville
- Cocke County

I-81:

Exits 1 to 4 in Jefferson County









RECOMMENDED HIGHWAY IMPROVEMENTS

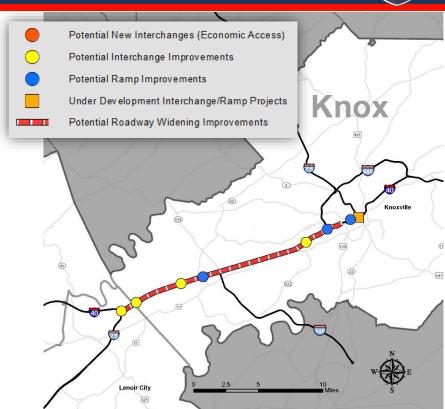




RECOMMENDED HIGHWAY IMPROVEMENTS

I-40, Knoxville area

- Interchange upgrades at Exit 369 and 373 (Watt Rd, Campbell Station Rd)
- Widen from I-75 junction to Exit 374 (Lovell Rd)
- Widen from Exit 374 to Exit 385 (I-640)
- Extend westbound lanes from Alcoa Hwy.
 entrance ramp so that one lane exits to I-640,
 one lane continues through on I-40
- Separate eastbound traffic between Exits 383 (Papermill) and 385 (I-640)
- Improve eastbound off-ramps at Exit 374 (Lovell Rd), Exit 385 (I-640)
- Improve westbound off-ramp at Exit 387 (Western Ave)



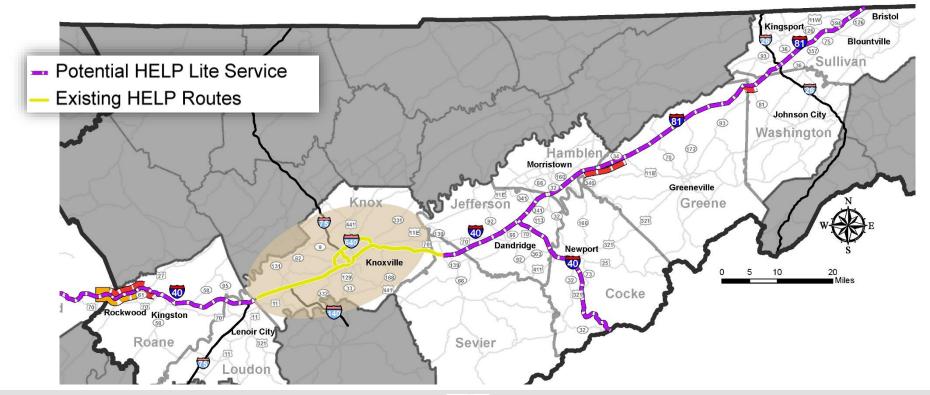






RECOMMENDED SAFETY IMPROVEMENTS





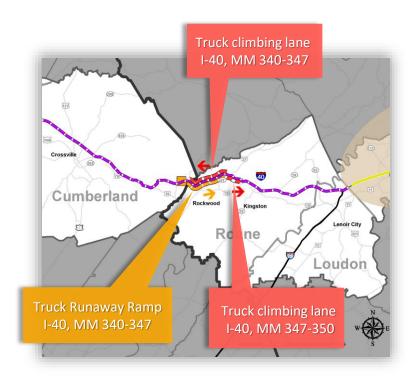


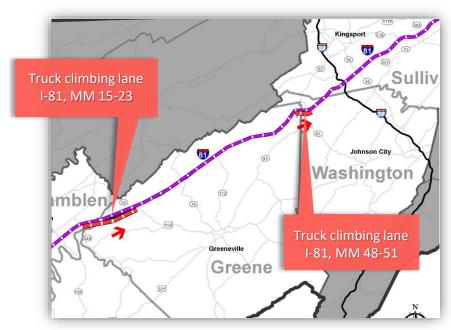




RECOMMENDED SAFETY IMPROVEMENTS













RECOMMENDED SAFETY IMPROVEMENTS











TRANSPORTATION SYSTEMS MANAGEMENT & OPERATIONS



TSMO

- Management of transportation facilities with strategies to maximize their existing efficiency
- Often involves technology but not always
- Can delay the need to physically expand the facility

Examples of TSMO strategies:

- ✓ Real-time traveler information
- ✓ Integrated corridor management (ICM)
- ✓ Managed lanes
- Ramp metering



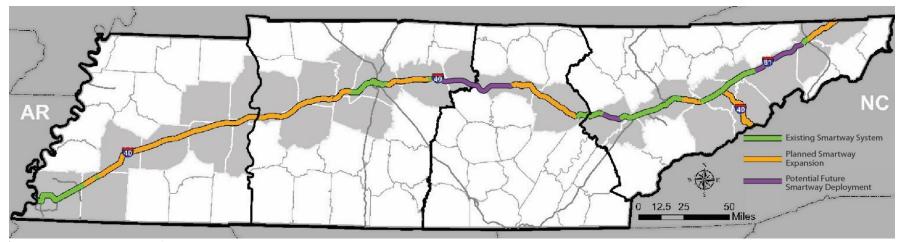






RECOMMENDED SMARTWAY EXPANSION







Smartway Expansion includes:

- Radar speed detection
- Roadway weather sensors

- CCTV cameras
- Dynamic message signs





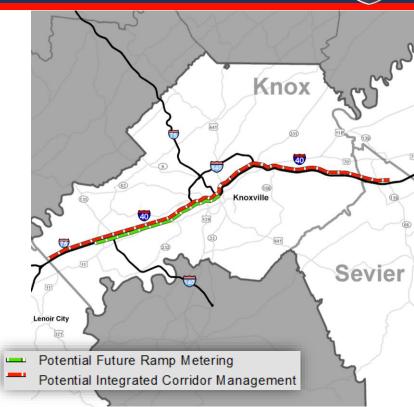


RECOMMENDED TSMO STRATEGIES



I-40, Knoxville area

- Future Integrated Corridor Management (ICM) from I-75 to Exit 407 (Sevierville)
 - Adaptive signal timing equipment on local arterial highways is key
- Potential ramp metering between west Knox County and downtown Knoxville



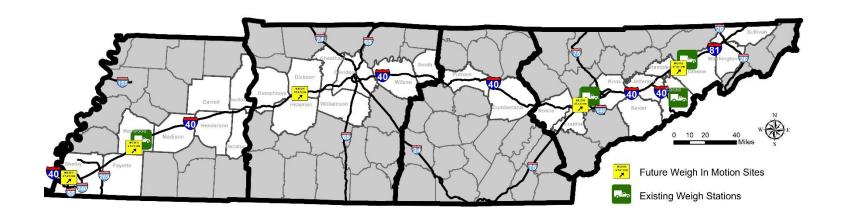






WEIGH IN MOTION TECHNOLOGY





Future Weigh in Motion sites on I-40 and I-81:

Shelby County

- Dickson County
- Greene County

- Haywood County
- Knox County







ELECTRIC VEHICLES / ALTERNATIVE FUELS







National EV "Corridor Ready" guidelines:

- Public DC fast charging stations at least every 50 miles
- Stations no farther than 5 miles off the corridor
- Equipped with multiple connector types





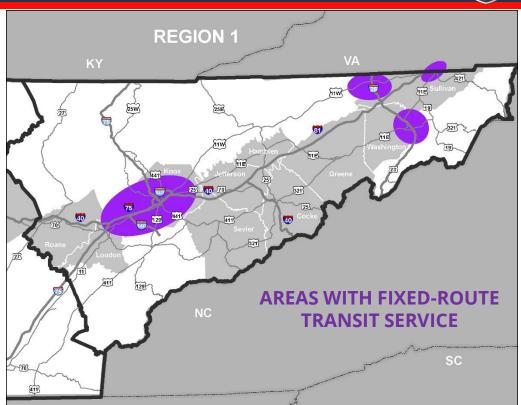




TRANSIT SERVICE



- Intercity services
- Regional services
- Carpool, vanpool programs



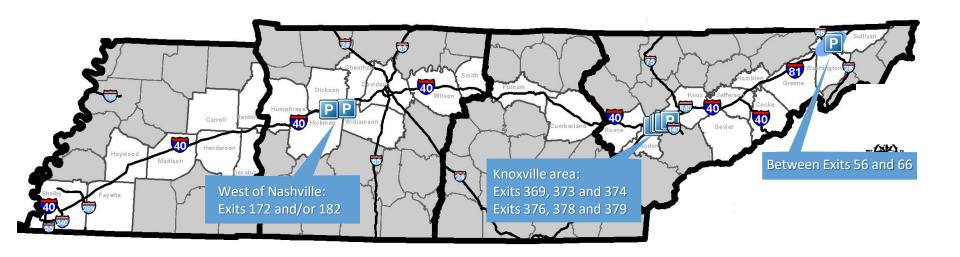






FUTURE PARK AND RIDE FACILITIES











HOW TO SHARE YOUR INPUT



Q&A session at today's virtual meeting

Visit the project website:

www.tn.gov/tdot/i-40-81-study.html

Take our survey:

https://www.surveymonkey.com/r/I4081Study

Call or e-mail:

Troy Ebbert, TDOT Reg. 1 Planning Supv. (865) 594-2662 or Troy.J.Ebbert@tn.gov

Joan Barnfield, TDOT Project Manager (615) 253-2418 or <u>Joan.Barnfield@tn.gov</u>

Mail a letter:

Attention: Joan Barnfield TDOT Long Range Planning Division 505 Deaderick Street, Suite 900 Nashville, TN 37243-0349







DISCUSSION, QUESTIONS, COMMENTS









