Welcome to the webinar! We'll begin shortly.



# I-40/81 Multimodal Corridor Study

Round 2 Virtual Public Meetings



# I-40/81 Multimodal Corridor Study

Round 2 Virtual Public Meetings

## TODAY'S AGENDA

40 81 CORRIDOR STUDY

- Study Purpose
- Types of Needs Identified on I-40 and I-81
- Recommended Solutions
- Discussion / Questions







## STUDY PURPOSE



### WHAT THIS STUDY IS:

✓ A 20-year, phased set of recommended transportation improvements for the I-40 and I-81 corridors

### **PURPOSE:**

- ✓ Guidance for decision-makers regarding future projects
- Promote coordination with stakeholders on the future of this corridor

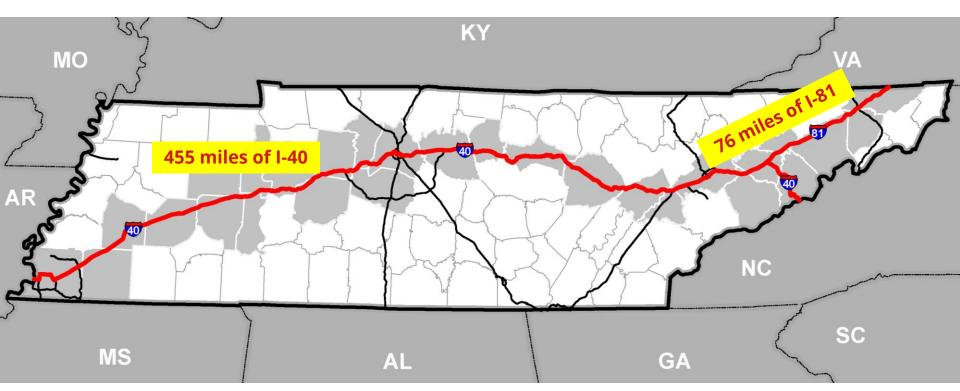






## **CORRIDOR STUDY AREA**





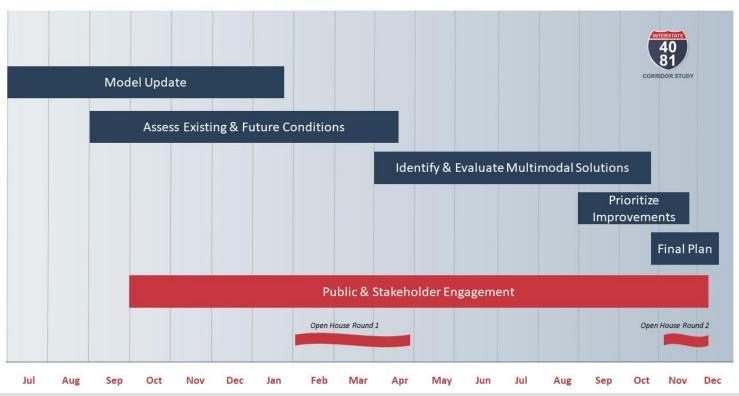






## **STUDY TIMELINE**











## RECOMMENDED SOLUTION TYPES




**Highway Expansion** 

**Safety** 

**Transportation Systems Management & Operations** 

**Freight** 

**Transit** 



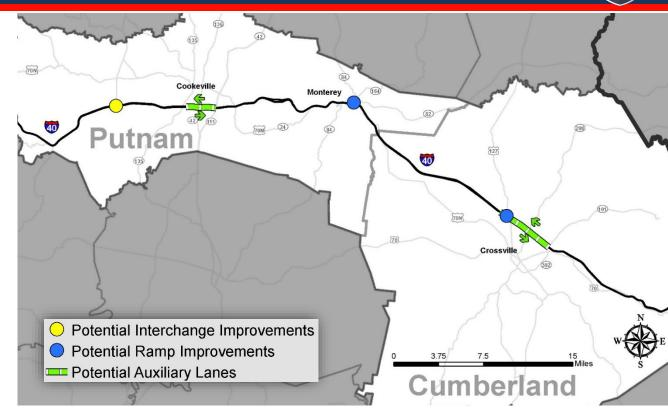




## RECOMMENDED HIGHWAY IMPROVEMENTS



- Interchange upgrade at Exit 280
  - Also widen SR 56 (Baxter Rd) through interchange
- Add auxiliary lanes:
  - Cookeville: between Exits 286 and 288
  - Crossville: between Exits 317 and 322
- Exit 301 Add deceleration lane at westbound off-ramp from US 70N/SR 24
- Exit 317 reconfigure intersection to remove islands at ramps





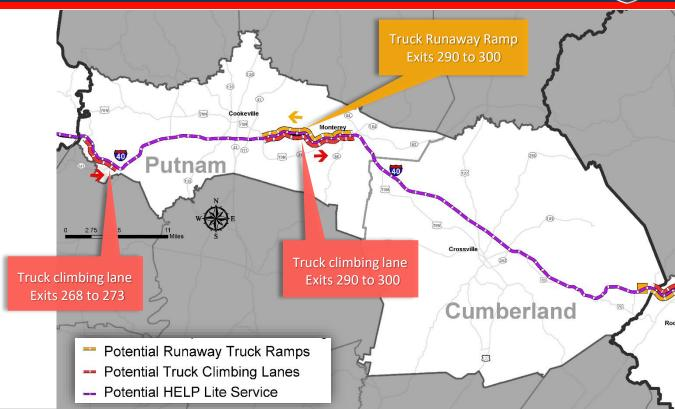




### RECOMMENDED SAFETY IMPROVEMENTS



- Truck climbing lanes
  - Buffalo Valley area
  - Monterey Mountain
- Truck runaway ramp at Monterey Mountain
- Limits are approximate further preliminary engineering to determine appropriate placement





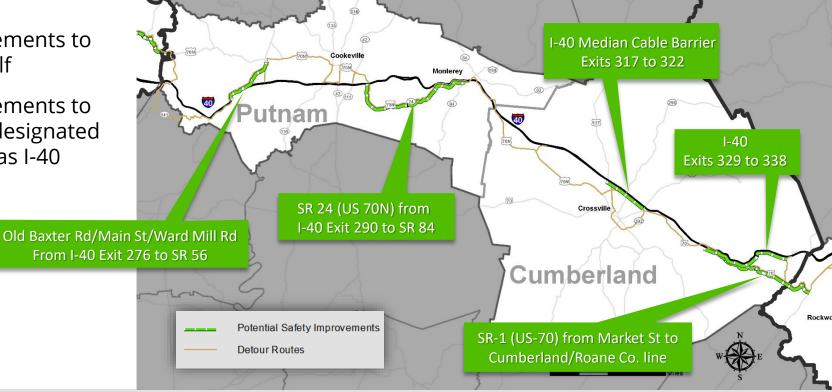




### RECOMMENDED SAFETY IMPROVEMENTS

40 81

- Improvements to I-40 itself
- Improvements to routes designated for use as I-40 detours









### TRANSPORTATION SYSTEMS MANAGEMENT & OPERATIONS



#### **TSMO**

- Management of transportation facilities with strategies to maximize their existing efficiency
- Often involves technology but not always
- Can delay the need to physically expand the facility

### **Examples of TSMO strategies:**

- Real-time traveler information
- ✓ Integrated corridor management (ICM)
- ✓ Managed lanes
- Ramp metering



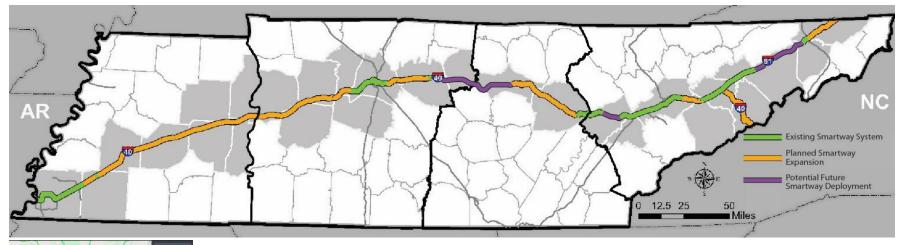






## RECOMMENDED SMARTWAY EXPANSION







### **Smartway Expansion includes:**

- Radar speed detection
- Roadway weather sensors
- CCTV cameras
- Dynamic message signs

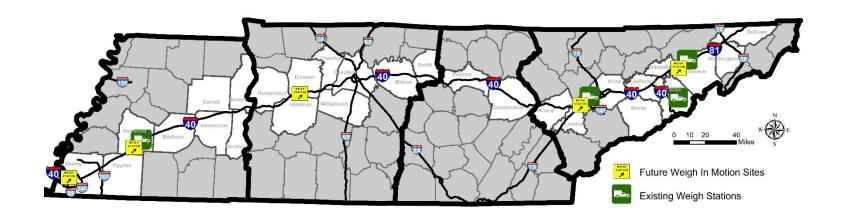






## WEIGH IN MOTION TECHNOLOGY





#### **Future Weigh in Motion sites on I-40 and I-81:**

Shelby County

- Dickson County
- Greene County

- Haywood County
- Knox County







## ELECTRIC VEHICLES / ALTERNATIVE FUELS







#### **National EV "Corridor Ready" guidelines:**

- Public DC fast charging stations at least every 50 miles
- Stations no farther than 5 miles off the corridor
- Equipped with multiple connector types



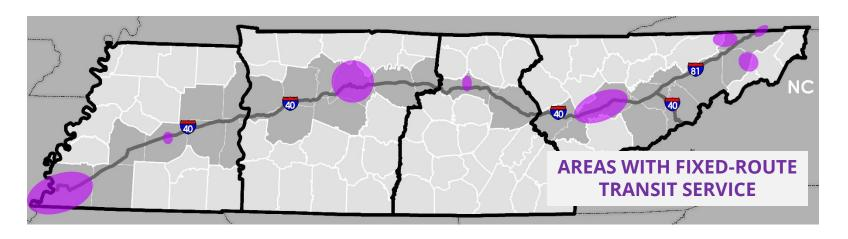






## TRANSIT SERVICE





- Intercity services
- Regional services
- Carpool, vanpool programs

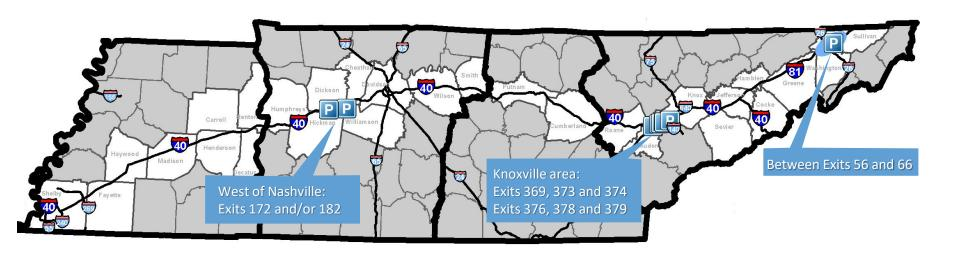






## FUTURE PARK AND RIDE FACILITIES











### **HOW TO SHARE YOUR INPUT**



Q&A session at today's virtual meeting

#### Visit the project website:

www.tn.gov/tdot/i-40-81-study.html

#### Take our survey:

https://www.surveymonkey.com/r/I4081Study

#### Call or e-mail:

Andrea Noel, TDOT Reg. 2 Planning Supv. (423) 510-1213 or <a href="mailto:Andrea.Noel@tn.gov">Andrea.Noel@tn.gov</a>

Joan Barnfield, TDOT Project Manager (615) 253-2418 or <u>Joan.Barnfield@tn.gov</u>

#### Mail a letter:

Attention: Joan Barnfield TDOT Long Range Planning Division 505 Deaderick Street, Suite 900 Nashville, TN 37243-0349







## DISCUSSION, QUESTIONS, COMMENTS



