Welcome to the webinar! We'll begin shortly.



I-40/81 Multimodal Corridor Study Round 2 Virtual Public Meetings

December 10, 2020



I-40/81 Multimodal Corridor Study Round 2 Virtual Public Meetings

December 10, 2020



- Study Purpose
- Types of Needs Identified on I-40 and I-81
- Recommended Solutions
- Discussion / Questions







WHAT THIS STUDY IS:

 A 20-year, phased set of recommended transportation improvements for the I-40 and I-81 corridors

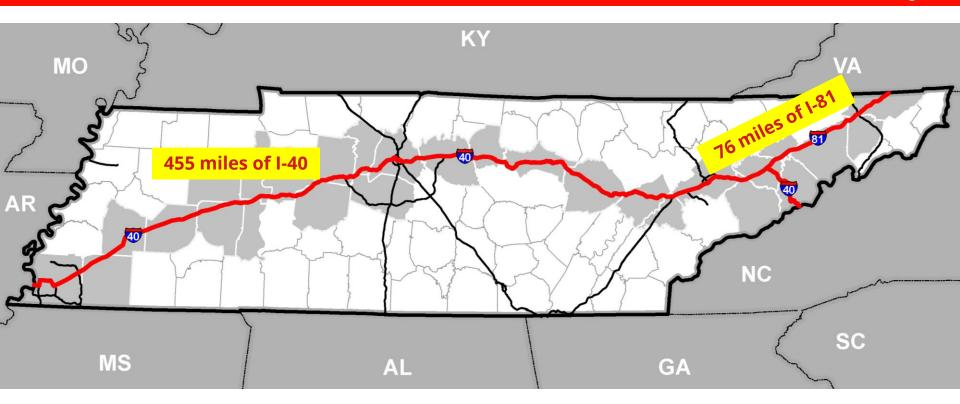
PURPOSE:

- Guidance for decision-makers regarding future projects
- Promote coordination with stakeholders on the future of this corridor





CORRIDOR STUDY AREA

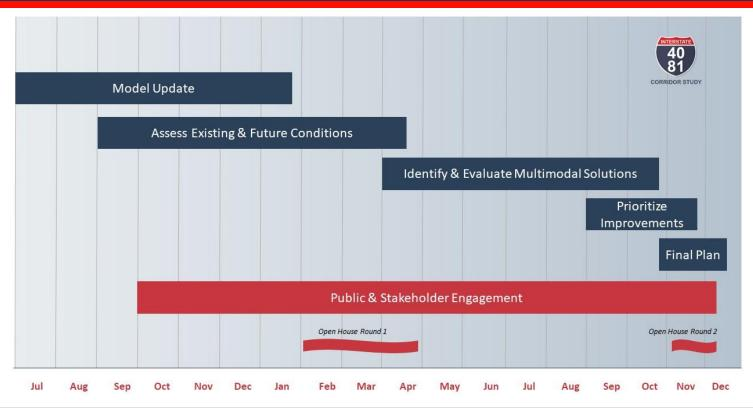






INTERSTATE

STUDY TIMELINE











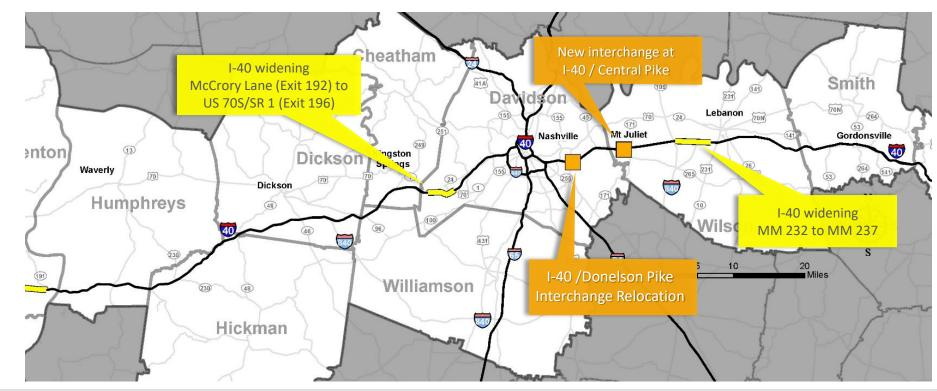


RECOMMENDED SOLUTION TYPES



PROJECTS IN THE IMPROVE ACT

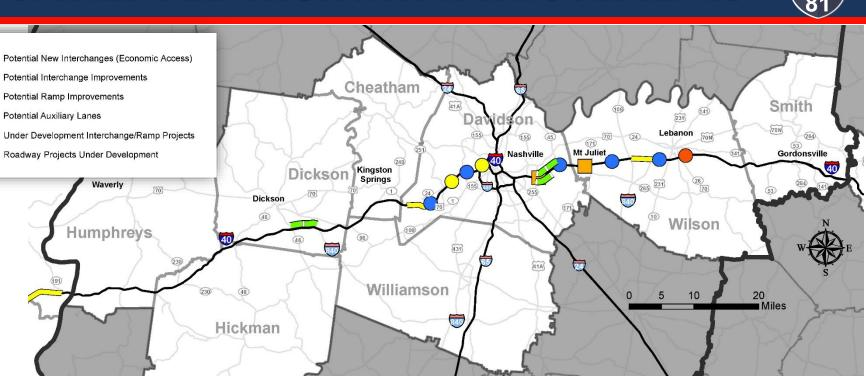








RECOMMENDED HIGHWAY IMPROVEMENTS





 \bigcirc

Potential Ramp Improvements

Waverly

Potential Auxiliary Lanes



INTERSTATE

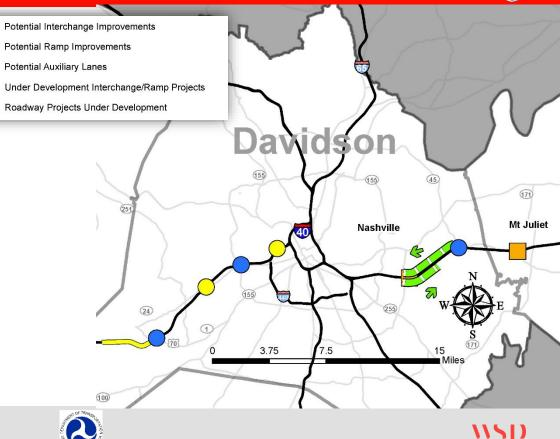
RECOMMENDED HIGHWAY IMPROVEMENTS

 \bigcirc





- Exit 196 (Bellevue, US 70S) ramp improvements
- Exit 201 (Charlotte Pike) interchange upgrade
- Exit 205 (Briley Pkwy/White Bridge Rd) – ramp improvements
- Exit 207 (Jefferson St/28th Ave. N) interchange upgrade
- Auxiliary lanes:
 - Eastbound from Exit 216 (Donelson Pk) to Exit 219 (Stewarts Ferry Pk)
 - Westbound from Exit 216 (Donelson Pk) to entrance ramp from Old Hickory Blvd
- Exit 221 (Old Hickory Blvd) ramp improvements







INTERSTATE

RECOMMENDED HIGHWAY IMPROVEMENTS

West of Inner Loop

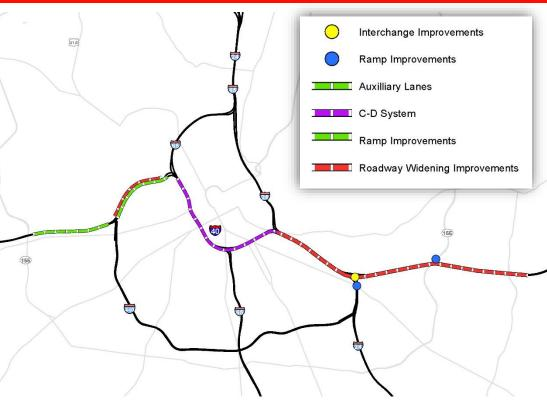
- Westbound, widen I-40 from I-65 to I-440
- Eastbound, create auxiliary lane from Briley Pkwy Exit 206 (I-40/440) by extending Briley Pkwy ramp
- Eastbound, add auxiliary lane between I-440 onramp and I-65 off-ramp

Inner Loop

 Collector-distributor road system through downtown

East of Inner Loop

- Widen I-40/24 to newly relocated Donelson Pike interchange
- Improvements to I-40/24/440 junction
- Ramp improvements at Briley Pkwy northbound
- Reconfigure ramps at Murfreesboro Pk

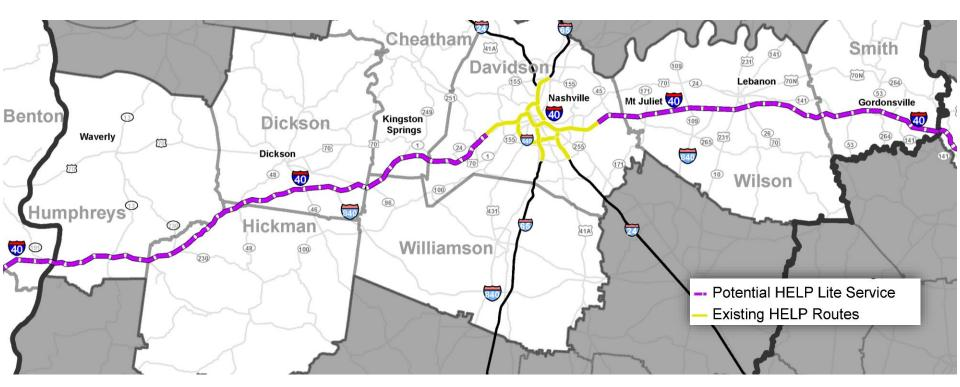






RECOMMENDED SAFETY IMPROVEMENTS

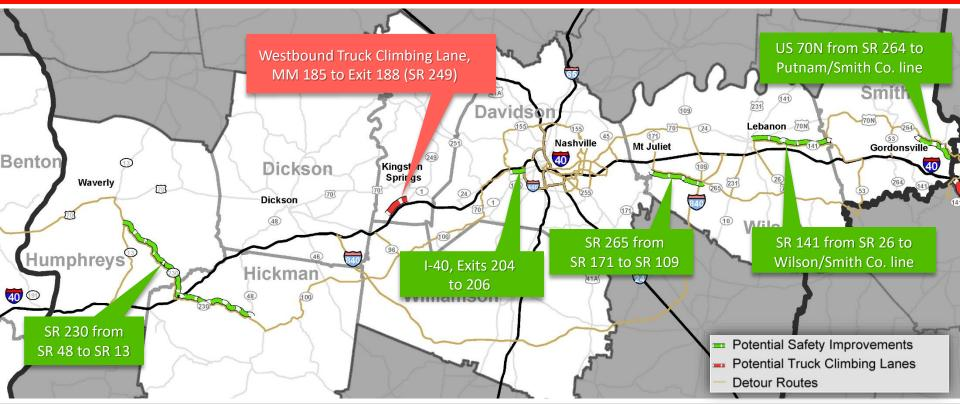








RECOMMENDED SAFETY IMPROVEMENTS







INTERSTATE

TRANSPORTATION SYSTEMS MANAGEMENT & OPERATIONS

TSMO

- Management of transportation facilities with strategies to maximize their existing efficiency
- Often involves technology but not always
- Can delay the need to physically expand the facility

Examples of TSMO strategies:

- Real-time traveler information
- Integrated corridor management (ICM)
- Managed lanes
- ✓ Ramp metering



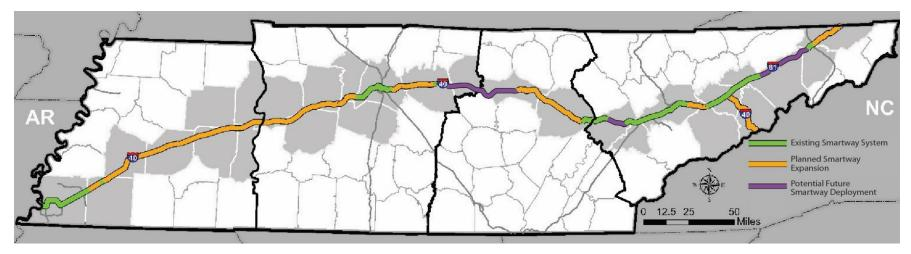




INTERSTATE

RECOMMENDED SMARTWAY EXPANSION





I-40 WB @ Old Hickory Boulavard (Hermitage) (MM 221.22) (R3_113)



Smartway Expansion includes:

- Radar speed detection
- Roadway weather sensors
- CCTV cameras
- Dynamic message signs

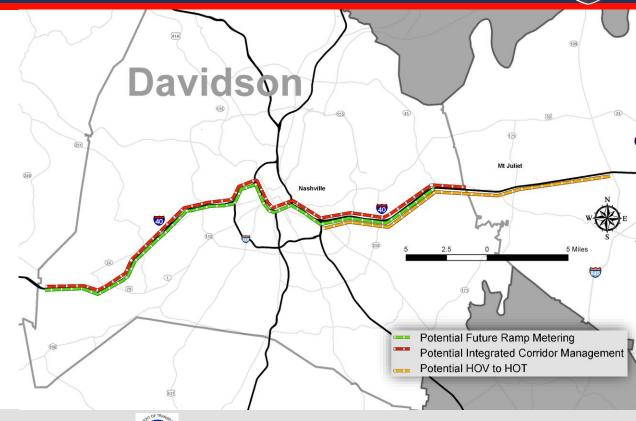




RECOMMENDED TSMO STRATEGIES

I-40, Nashville area

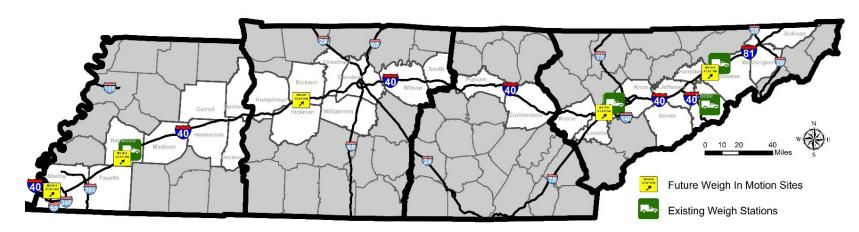
- Integrated Corridor Management from Exit 192 (McCrory Ln) to Exit 221 (Old Hickory Blvd)
- Potential HOV to HOT lane conversion, east side of Nashville (Exit 216, Briley Pkwy to Exit 232, SR 109)
- Potential ramp metering from Exit 192 (McCrory Ln) to Exit 221 (Old Hickory Blvd)





INTERSTAT

WEIGH IN MOTION TECHNOLOGY



Future Weigh in Motion sites on I-40 and I-81:

- Shelby County
- Dickson County
 - Greene County

- Haywood County
- Knox County



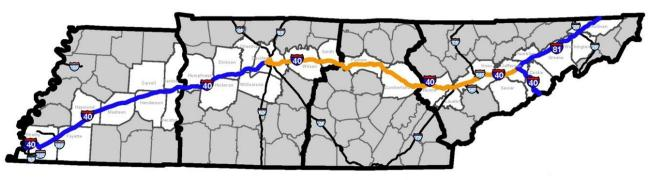


INTERSTATE

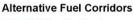
ELECTRIC VEHICLES / ALTERNATIVE FUELS







Legend





EV Corridor Pending

National EV "Corridor Ready" guidelines:

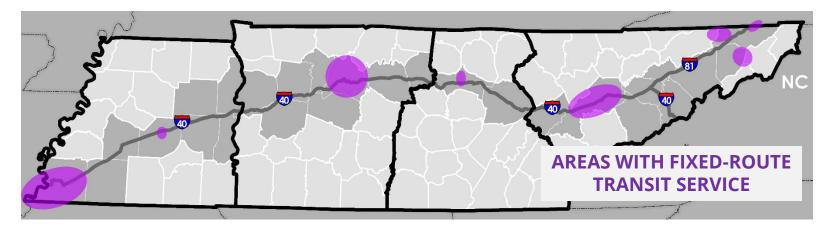
- Public DC fast charging stations at least every 50 miles
- Stations no farther than 5 miles off the corridor
- Equipped with multiple connector types





TRANSIT SERVICE



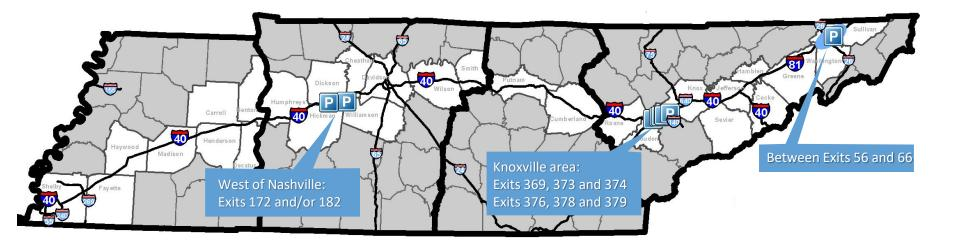


- Intercity services
- Regional services
- Carpool, vanpool programs





FUTURE PARK AND RIDE FACILITIES







INTERSTATE

HOW TO SHARE YOUR INPUT



Q&A session at today's virtual meeting Visit the project website:

www.tn.gov/tdot/i-40-81-study.html

Take our survey:

https://www.surveymonkey.com/r/I4081Study

Contact TDOT:

Jonathan Russell, OCT Planning Supervisor (615) 532-3563 or <u>Jonathan.Russell@tn.gov</u> Joan Barnfield, TDOT Project Manager (615) 253-2418 or <u>joan.barnfield@tn.gov</u>

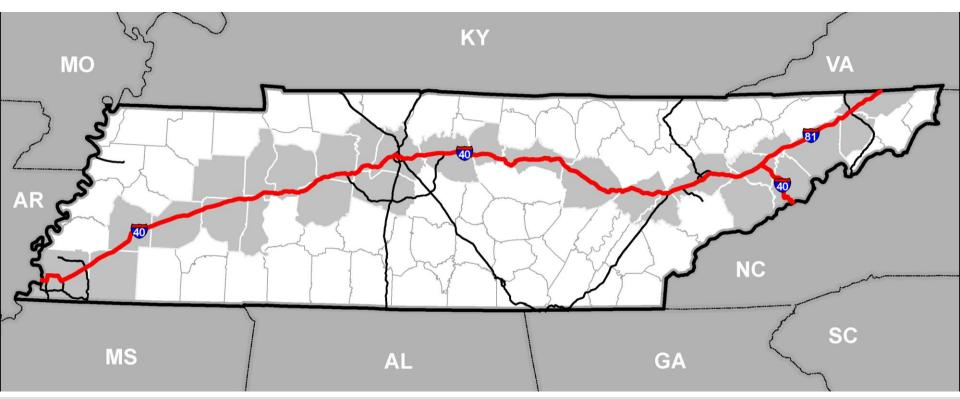
Send Letter to TDOT:

Attention: Joan Barnfield TDOT Long Range Planning Division 505 Deaderick Street, Suite 900 Nashville, TN 37243-0349





DISCUSSION, QUESTIONS, COMMENTS







INTERSTATE