TITLE SHEET MAP DOCUMENTATION

Acrobat pdf document describing procedure to set up the location map on a title sheet using T.D.O.T. Roadway Design Division maps with MicroStation.

Table of Contents

| Download T.D.O.T. Roadway Design Division County map(s) to your Working Project Folder:2 | |
|--|----------|
| Attach the County Map(s) to a New Title Sheet2 | |
| Method #1: | |
| Method #2: | Page 1 |
| Title Sheet Levels for Plan Phases | |
| TDOT – Preliminary Title Sheet6 | |
| TDOT – Right-Of-Way Title Sheet7 | |
| TDOT – Construction Title Sheet | |
| TDOT – Construction #2 Title Sheet9 | |
| Consultant – Preliminary Title Sheet10 | |
| Consultant – Right-Of-Way Title Sheet11 | |
| Consultant – Construction Title Sheet12 | |
| Consultant – Construction #2 Title Sheet13 | |
| Resurfacing Title Sheet | |
| Resurface and Safety Title Sheet15 | |
| ROW Utilities Only Title Sheet | |
| Other Mapping files | |
| Using City and Planimetric Maps or Other Non-NAD83 Maps17 | |

Download T.D.O.T. Roadway Design Division County map(s) to your Working Project Folder:

Page | 2 1. Go to

https://www.tn.gov/content/tn/tdot/roadway-design/design-standards/design-caddfiles/tennessee-map-files-for-microstation.html

 Download the county map(s) to your project folder. In the Power Archiver extraction dialog click on the "..." browse button and go to your project folder. Then click on Start to download the file.

The files are listed by county name. All maps are in NAD 83 English mapping coordinates as set up in the standard T.D.O.T. Design Division English MicroStation DGN seed file. Graphics are set for scale 1" = 5280'

Attach the County Map(s) to a New Title Sheet

We provide two methods to create a title sheet. The difference between both methods is that method #1 provides both Preliminary and R.O.W. Index Of Sheet embedded in the seed file. In method #2, you will need to attach the index yourself.

Method #1:

1. Create a new DGN file for the title sheet.

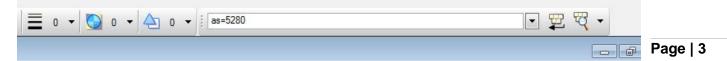
| 📕 File Open - C:\ | Users\jj04415\Desktop\Bradley\ | | | | X |
|-------------------|--------------------------------|---------------|------|-------------|---|
| Look in: | 鷆 Bradley | - G 👂 📂 🛄- | 1 | 2D - V8 DGN | |
| æ | Name | Date modified | Туре | | - |

2. Select a new seed file named: Title Sheet.dgn

| File name: Bradley.DGN | • | Save |
|---|--------------|--------|
| Save as type: MicroStation DGN Files (*.dgn) | • | Cancel |
| Seed: C:\Users\Public\MicroStation Standards\seed | \Title Sheet | Browse |

 Name the file 001.sht. See document <u>CADDV8.pdf</u>, section Standard Filenames for information on filenames.

- 4. Reference your alignment DGN file to the title sheet DGN file.
- 5. Set the active scale = 5280.



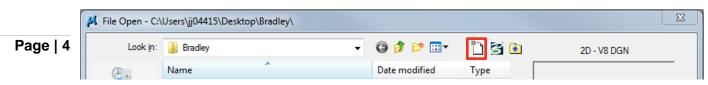
- Reference the county DGN file to the title sheet DGN file. In MicroStation go to File > References. In the Reference dialog box, go to Tools > Attach and select the county DGN file. Set Attachment Method to Coincident (or Coincident World) and select OK.
- 7. Fence the map area you need on the title sheet and do a clip boundary for the DGN county file.
 - a. In the Reference File dialog box, select the county map dgn, go to Tools > Clip
 Boundary. In the MicroStation Tool Settings box set Method to Active Fence, click on
 Use References Dialog List and data point to accept.
- In MicroStation, turn off level DESIGN SCRATCH User 1,(#30), in the county DGN reference and go to File > Save Settings.

Note:

The title sheet will plot at 1" = 5280'.

Method #2:

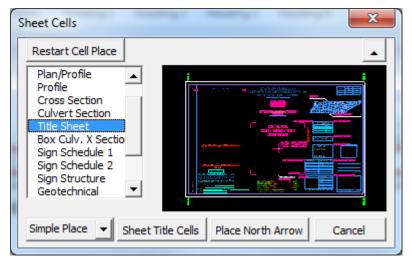
1. Create a new DGN file for the title sheet.



2. Select a new seed file named: seed2d.dgn

| le name: Bradley.DGN | • |
|---|---|
| ave as type: MicroStation DGN Files (*.dgn) | • |
| eed: C:\Users\Public\MicroStation Standards\seed\seed2d.dgn | |

3. Go to T.D.O.T. pulldown and select Sheet Cells, select Title Sheet



To link the word document for the Preliminary and R.O.W. Index of Sheet, please refer to "PRELIMINARY INDEX TITLE SHEET.dotx" or "RIGHT OF WAY INDEX TITLE

SHEET.dotx" located <u>HERE</u>.

NOTE: The **Preliminary Index Title Sheet** should be placed of level **410** and **Right Of Way Index Title Sheet** on level **411**. Use the ORIGIN snap points to ensure proper placement of the index sheet.

| Index Of Sheets | ~~~ |
|---|-------------|
| GIN TITLE SHEET | 1 |
| TYPICAL SECTIONS | 2, 2A1, 2A2 |
| DETAIL SHEETS | |
| RIGHT-OF-WAY NOTES, UTILITY NOTES and UTILITY OWNERS | 3 |
| RIGHT-OF-WAY ACQUISITION TABLE(S) and PROPERTY MAP(S) | 3A - 3B |
| PRESENT LAYOUT(S) | |
| RIGHT OF WAY DETAILS | 4A - 10A |
| PROPOSED LAYOUT(S) | 4B - 10B |
| PROPOSED PROFILE(S) | 4C -10C |
| RAMP PROFILE(S) | 11 - 12 |
| SIDE ROADS PROFILE(S) | |
| PRIVATE DRIVE AND FIELD ENTRANCE PROFILE(S) | |
| DRAINAGE MAP(S) | |
| CULVERT CROSS SECTION(S) | |
| ROADWAY CROSS SECTIONS | |
| SIDE ROAD CROSS SECTIONS | |

4. Please refer to steps 3 - 9 in the previous section to complete the title sheet.

Page | 5

Title Sheet Levels for Plan Phases

 $(\boxtimes$ - required, \square - not required, \boxtimes \square - level can be on or off)

TDOT – Preliminary Title Sheet

| Page 6 | ম ম ম ম ম ম ম ম ম ম ম ম ম ম ম ম ম ম ম | 30 32 61 62 280 | DESIGN – SCRATCH – User 1 DESIGN – CENTERLINE – Proposed Text DESIGN – SHEET – Linework DESIGN – SHEET – Corner Text DESIGN – SHEET – Plot Shape |
|----------|---|-----------------------------|---|
| | N N N | 400 401 402 403 | DESIGN – TITLE SHEET – TITLE SHEET PROPERTIES – TDOT IDENTIFICATION BLOCK DESIGN – TITLE SHEET – TITLE SHEET PROPERTIES – CONSULTANT IDENTIFICATION BLOCK DESIGN – TITLE SHEET – TITLE SHEET PROPERTIES – TEXT DESIGN – TITLE SHEET – TITLE SHEET PROPERTIES – LINE WORK |
| | N N | 405 406 | DESIGN – TITLE SHEET – STATE MAP – STATE AND COUNTIES BORDER DESIGN – TITLE SHEET – STATE MAP – COUNTY NAMES |
| | $\overline{\mathbf{M}}$ | 410 | DESIGN – TITLE SHEET – SHEET AND INDEX – PRELIMINARY PHASE |
| | | 411 | DESIGN – TITLE SHEET – SHEET AND INDEX – RIGHT-OF-WAY PHASE |
| | | 412 | DESIGN – TITLE SHEET – SHEET AND INDEX – CONSTRUCTION PHASE |
| | | 412 | DESIGN – TITLE SHEET – SHEET AND INDEX – RESURFACING |
| | | - | |
| | | 414 | DESIGN – TITLE SHEET – SHEET AND INDEX – RESURFACING AND SAFETY |
| | \mathbf{N} | 420 | DESIGN – TITLE SHEET – PROJECT LENGTH – ROW |
| | | 421 | DESIGN – TITLE SHEET – PROJECT LENGTH – CONSTRUCTION #1 |
| | | 422 | DESIGN – TITLE SHEET – PROJECT LENGTH – CONSTRUCTION #2 |
| | | 423 | DESIGN – TITLE SHEET – PROJECT LENGTH – RESURFACING (RIDING SURFACE) |
| | | 424 | DESIGN – TITLE SHEET – PROJECT LENGTH – RESURFACING (NON-RIDING SURFACE) |
| | | 425 | DESIGN – TITLE SHEET – PROJECT LENGTH – RESURFACING ONLY |
| | | 426 | DESIGN – THEE SHEET – PROJECT LENGTH – ROW UTILITIES ONLY |
| | | 420 | DESIGN - THE SHEET - PROJECT LENGTH - ROW UTILITIES ONLY |
| | \mathbf{N} | 430 | DESIGN – TITLE SHEET – PROJECT DESCRIPTION – PRELIMINARY |
| | | 431 | DESIGN – TITLE SHEET – PROJECT DESCRIPTION – ROW |
| | | 432 | DESIGN – TITLE SHEET – PROJECT DESCRIPTION – CONSTRUCTION |
| | | 432 | DESIGN – TITLE SHEET – PROJECT DESCRIPTION – CONSTRUCTION #2 |
| | | 433 | DESIGN – TITLE SHEET – PROJECT DESCRIPTION – CONSTRUCTION #2 |
| | | - | |
| | | 435 | DESIGN – TITLE SHEET – PROJECT DESCRIPTION – RESURFACING |
| | | 436 | DESIGN – TITLE SHEET – PROJECT DESCRIPTION – RESURFACING SAFETY |
| | | 440 441 | DESIGN – TITLE SHEET – REVISION TEXT – ROW DESIGN – TITLE SHEET – REVISION TEXT – CONSTRUCTION |
| | _ | 48- | |
| | _⊠ | 450 | DESIGN – TITLE SHEET – TITLE SHEET BLOCKS – TRAFFIC DATA BLOCK #1 (SURVEY DATA) |
| | | 451 | DESIGN – TITLE SHEET – TITLE SHEET BLOCKS – TRAFFIC DATA BLOCK #2 |
| | | 452 | DESIGN – TITLE SHEET – TITLE SHEET BLOCKS – TRAFFIC DATA BLOCK #3 |
| | | 453 | DESIGN – TITLE SHEET – TITLE SHEET BLOCKS – DESIGN EXCEPTION |
| | | 454 | DESIGN – TITLE SHEET – TITLE SHEET BLOCKS – ROAD TO BE CLOSED |
| | $\mathbf{\nabla}$ | 455 | DESIGN – TITLE SHEET – TITLE SHEET BLOCKS – NO EXCLUSIONS |
| | \square | 456 | DESIGN – TITLE SHEET – TITLE SHEET BLOCKS – EXCLUSIONS |
| | \square | 457 | DESIGN – TITLE SHEET – TITLE SHEET BLOCKS – TRAFFIC DATA BLOCK #4 (RESURFACE AND SAFETY) |
| | \mathbf{N} | 460 | DESIGN – TITLE SHEET – LOCATION MAP – COUNTY MAP |
| | ₹ M | 460 | DESIGN – TITLE SHEET – LOCATION MAP – COUNTY MAP DESIGN – TITLE SHEET – LOCATION MAP – ADDITIONAL TEXT - PRELIMINARY |
| | | | |
| | | 462 | DESIGN – TITLE SHEET – LOCATION MAP – ADDITIONAL TEXT - ROW |
| | | 463 | DESIGN – TITLE SHEET – LOCATION MAP – ADDITIONAL TEXT - CONSTRUCTION #1 |
| | | 464 | DESIGN – TITLE SHEET – LOCATION MAP – ADDITIONAL TEXT - CONSTRUCTION #2 |

TDOT - Right-Of-Way Title Sheet

| র র র র র | 30 32 61 62 280 | DESIGN – SCRATCH – User 1 DESIGN – CENTERLINE – Proposed Text DESIGN – SHEET – Linework DESIGN – SHEET – Corner Text DESIGN – SHEET – Plot Shape | |
|--|---|---|--|
| <u>ସ</u> ସ ସ | 400 401 402 403 | DESIGN - TITLE SHEET - TITLE SHEET PROPERTIES - TDOT IDENTIFICATION BLOCKPage 7DESIGN - TITLE SHEET - TITLE SHEET PROPERTIES - CONSULTANT IDENTIFICATION BLOCKDESIGN - TITLE SHEET - TITLE SHEET PROPERTIES - TEXTDESIGN - TITLE SHEET - TITLE SHEET PROPERTIES - LINE WORKPage 7 | |
| N N | 405 406 | DESIGN – TITLE SHEET – STATE MAP – STATE AND COUNTIES BORDER DESIGN – TITLE SHEET – STATE MAP – COUNTY NAMES | |
| | 410 411 412 413 414 | DESIGN – TITLE SHEET – SHEET AND INDEX – PRELIMINARY PHASE DESIGN – TITLE SHEET – SHEET AND INDEX – RIGHT-OF-WAY PHASE DESIGN – TITLE SHEET – SHEET AND INDEX – CONSTRUCTION PHASE DESIGN – TITLE SHEET – SHEET AND INDEX – RESURFACING DESIGN – TITLE SHEET – SHEET AND INDEX – RESURFACING AND SAFETY | |
| | 420 421 422 423 424 425 426 | DESIGN – TITLE SHEET – PROJECT LENGTH – ROW DESIGN – TITLE SHEET – PROJECT LENGTH – CONSTRUCTION #1 DESIGN – TITLE SHEET – PROJECT LENGTH – CONSTRUCTION #2 DESIGN – TITLE SHEET – PROJECT LENGTH – RESURFACING (RIDING SURFACE) DESIGN – TITLE SHEET – PROJECT LENGTH – RESURFACING (NON-RIDING SURFACE) DESIGN – TITLE SHEET – PROJECT LENGTH – RESURFACING ONLY DESIGN – TITLE SHEET – PROJECT LENGTH – ROW UTILITIES ONLY | |
| | 430 431 432 433 434 435 436 | DESIGN – TITLE SHEET – PROJECT DESCRIPTION – PRELIMINARY DESIGN – TITLE SHEET – PROJECT DESCRIPTION – ROW DESIGN – TITLE SHEET – PROJECT DESCRIPTION – CONSTRUCTION DESIGN – TITLE SHEET – PROJECT DESCRIPTION – CONSTRUCTION #2 DESIGN – TITLE SHEET – PROJECT DESCRIPTION – ROW UTILITIES ONLY DESIGN – TITLE SHEET – PROJECT DESCRIPTION – RESURFACING DESIGN – TITLE SHEET – PROJECT DESCRIPTION – RESURFACING DESIGN – TITLE SHEET – PROJECT DESCRIPTION – RESURFACING SAFETY | |
| | 440 441 | DESIGN – TITLE SHEET – REVISION TEXT – ROW DESIGN – TITLE SHEET – REVISION TEXT – CONSTRUCTION | |
| 8 8 9 9 9 9 9 9 9 8 8 8 8 9 9 9 9 9 9 9 | 450 451 452 453 454 455 456 457 460 | DESIGN - TITLE SHEET - TITLE SHEET BLOCKS - TRAFFIC DATA BLOCK #1 (SURVEY DATA) DESIGN - TITLE SHEET - TITLE SHEET BLOCKS - TRAFFIC DATA BLOCK #2 DESIGN - TITLE SHEET - TITLE SHEET BLOCKS - TRAFFIC DATA BLOCK #3 DESIGN - TITLE SHEET - TITLE SHEET BLOCKS - DESIGN EXCEPTION DESIGN - TITLE SHEET - TITLE SHEET BLOCKS - NO EXCLUSIONS DESIGN - TITLE SHEET - TITLE SHEET BLOCKS - NO EXCLUSIONS DESIGN - TITLE SHEET - TITLE SHEET BLOCKS - TRAFFIC DATA BLOCK #4 (RESURFACE AND SAFETY) DESIGN - TITLE SHEET - TITLE SHEET BLOCKS - TRAFFIC DATA BLOCK #4 (RESURFACE AND SAFETY) | |
| | 460 461 462 463 464 | DESIGN – TITLE SHEET – LOCATION MAP – COUNTY MAP DESIGN – TITLE SHEET – LOCATION MAP – ADDITIONAL TEXT - PRELIMINARY DESIGN – TITLE SHEET – LOCATION MAP – ADDITIONAL TEXT - ROW DESIGN – TITLE SHEET – LOCATION MAP – ADDITIONAL TEXT - CONSTRUCTION #1 DESIGN – TITLE SHEET – LOCATION MAP – ADDITIONAL TEXT - CONSTRUCTION #2 | |

James K. Polk Bldg. • 505 Deaderick Street, Suite 1200 • Nashville, TN 37243

Email: <u>TDOT.CADDSupport@tn.gov</u> • Website: <u>CADD Support</u>

TDOT – Construction Title Sheet

| | র র র র র | 30 32 61 62 280 | DESIGN – SCRATCH – User 1 DESIGN – CENTERLINE – Proposed Text DESIGN – SHEET – Linework DESIGN – SHEET – Corner Text DESIGN – SHEET – Plot Shape |
|----------|-----------------|---|---|
| Page 8 | 区 口 区 | 400 401 402 403 | DESIGN – TITLE SHEET – TITLE SHEET PROPERTIES – TDOT IDENTIFICATION BLOCK DESIGN – TITLE SHEET – TITLE SHEET PROPERTIES – CONSULTANT IDENTIFICATION BLOCK DESIGN – TITLE SHEET – TITLE SHEET PROPERTIES – TEXT DESIGN – TITLE SHEET – TITLE SHEET PROPERTIES – LINE WORK |
| | \mathbf{N} | 405 406 | DESIGN – TITLE SHEET – STATE MAP – STATE AND COUNTIES BORDER DESIGN – TITLE SHEET – STATE MAP – COUNTY NAMES |
| | | 410 411 412 413 414 | DESIGN – TITLE SHEET – SHEET AND INDEX – PRELIMINARY PHASE DESIGN – TITLE SHEET – SHEET AND INDEX – RIGHT-OF-WAY PHASE DESIGN – TITLE SHEET – SHEET AND INDEX – CONSTRUCTION PHASE DESIGN – TITLE SHEET – SHEET AND INDEX – RESURFACING DESIGN – TITLE SHEET – SHEET AND INDEX – RESURFACING AND SAFETY |
| | | 420 421 422 423 424 425 426 | DESIGN – TITLE SHEET – PROJECT LENGTH – ROW DESIGN – TITLE SHEET – PROJECT LENGTH – CONSTRUCTION #1 DESIGN – TITLE SHEET – PROJECT LENGTH – CONSTRUCTION #2 DESIGN – TITLE SHEET – PROJECT LENGTH – RESURFACING (RIDING SURFACE) DESIGN – TITLE SHEET – PROJECT LENGTH – RESURFACING (NON-RIDING SURFACE) DESIGN – TITLE SHEET – PROJECT LENGTH – RESURFACING ONLY DESIGN – TITLE SHEET – PROJECT LENGTH – ROW UTILITIES ONLY |
| | | 430 431 432 433 434 435 436 | DESIGN – TITLE SHEET – PROJECT DESCRIPTION – PRELIMINARY DESIGN – TITLE SHEET – PROJECT DESCRIPTION – ROW DESIGN – TITLE SHEET – PROJECT DESCRIPTION – CONSTRUCTION DESIGN – TITLE SHEET – PROJECT DESCRIPTION – CONSTRUCTION #2 DESIGN – TITLE SHEET – PROJECT DESCRIPTION – ROW UTILITIES ONLY DESIGN – TITLE SHEET – PROJECT DESCRIPTION – RESURFACING DESIGN – TITLE SHEET – PROJECT DESCRIPTION – RESURFACING DESIGN – TITLE SHEET – PROJECT DESCRIPTION – RESURFACING |
| | | 440 441 | DESIGN – TITLE SHEET – REVISION TEXT – ROW DESIGN – TITLE SHEET – REVISION TEXT – CONSTRUCTION |
| | 888888 | 450 451 452 453 454 455 456 457 | DESIGN - TITLE SHEET - TITLE SHEET BLOCKS - TRAFFIC DATA BLOCK #1 (SURVEY DATA) DESIGN - TITLE SHEET - TITLE SHEET BLOCKS - TRAFFIC DATA BLOCK #2 DESIGN - TITLE SHEET - TITLE SHEET BLOCKS - TRAFFIC DATA BLOCK #3 DESIGN - TITLE SHEET - TITLE SHEET BLOCKS - DESIGN EXCEPTION DESIGN - TITLE SHEET - TITLE SHEET BLOCKS - NO EXCLUSIONS DESIGN - TITLE SHEET - TITLE SHEET BLOCKS - NO EXCLUSIONS DESIGN - TITLE SHEET - TITLE SHEET BLOCKS - TRAFFIC DATA BLOCK #4 (RESURFACE AND SAFETY) |
| | | 460 461 462 463 464 | DESIGN – TITLE SHEET – LOCATION MAP – COUNTY MAP DESIGN – TITLE SHEET – LOCATION MAP – ADDITIONAL TEXT - PRELIMINARY DESIGN – TITLE SHEET – LOCATION MAP – ADDITIONAL TEXT - ROW DESIGN – TITLE SHEET – LOCATION MAP – ADDITIONAL TEXT - CONSTRUCTION #1 DESIGN – TITLE SHEET – LOCATION MAP – ADDITIONAL TEXT - CONSTRUCTION #2 |

James K. Polk Bldg. • 505 Deaderick Street, Suite 1200 • Nashville, TN 37243

Email: <u>TDOT.CADDSupport@tn.gov</u> • Website: <u>CADD Support</u>

TDOT – Construction #2 Title Sheet

| র র র র | 30 32 61 62 280 | DESIGN – SCRATCH – User 1 DESIGN – CENTERLINE – Proposed Text DESIGN – SHEET – Linework DESIGN – SHEET – Corner Text DESIGN – SHEET – Plot Shape | |
|---------------------------------------|---|---|----------|
| N N N | 400 401 402 403 | DESIGN – TITLE SHEET – TITLE SHEET PROPERTIES – TDOT IDENTIFICATION BLOCK DESIGN – TITLE SHEET – TITLE SHEET PROPERTIES – CONSULTANT IDENTIFICATION BLOCK DESIGN – TITLE SHEET – TITLE SHEET PROPERTIES – TEXT DESIGN – TITLE SHEET – TITLE SHEET PROPERTIES – LINE WORK | Page 9 |
| ম | 405 406 | DESIGN – TITLE SHEET – STATE MAP – STATE AND COUNTIES BORDER DESIGN – TITLE SHEET – STATE MAP – COUNTY NAMES | |
| | 410 411 412 413 414 | DESIGN – TITLE SHEET – SHEET AND INDEX – PRELIMINARY PHASE DESIGN – TITLE SHEET – SHEET AND INDEX – RIGHT-OF-WAY PHASE DESIGN – TITLE SHEET – SHEET AND INDEX – CONSTRUCTION PHASE DESIGN – TITLE SHEET – SHEET AND INDEX – RESURFACING DESIGN – TITLE SHEET – SHEET AND INDEX – RESURFACING AND SAFETY | |
| | 420 421 422 423 424 425 426 | DESIGN – TITLE SHEET – PROJECT LENGTH – ROW DESIGN – TITLE SHEET – PROJECT LENGTH – CONSTRUCTION #1 DESIGN – TITLE SHEET – PROJECT LENGTH – CONSTRUCTION #2 DESIGN – TITLE SHEET – PROJECT LENGTH – RESURFACING (RIDING SURFACE) DESIGN – TITLE SHEET – PROJECT LENGTH – RESURFACING (NON-RIDING SURFACE) DESIGN – TITLE SHEET – PROJECT LENGTH – RESURFACING ONLY DESIGN – TITLE SHEET – PROJECT LENGTH – ROW UTILITIES ONLY | |
| | 430 431 432 433 434 435 436 | DESIGN – TITLE SHEET – PROJECT DESCRIPTION – PRELIMINARY DESIGN – TITLE SHEET – PROJECT DESCRIPTION – ROW DESIGN – TITLE SHEET – PROJECT DESCRIPTION – CONSTRUCTION DESIGN – TITLE SHEET – PROJECT DESCRIPTION – CONSTRUCTION #2 DESIGN – TITLE SHEET – PROJECT DESCRIPTION – ROW UTILITIES ONLY DESIGN – TITLE SHEET – PROJECT DESCRIPTION – RESURFACING DESIGN – TITLE SHEET – PROJECT DESCRIPTION – RESURFACING SAFETY | |
| | 440 441 | DESIGN – TITLE SHEET – REVISION TEXT – ROW DESIGN – TITLE SHEET – REVISION TEXT – CONSTRUCTION | |
| R R R R R R R R R R R R R R R R R R R | 450 451 452 453 454 455 456 457 460 | DESIGN – TITLE SHEET – TITLE SHEET BLOCKS – TRAFFIC DATA BLOCK #1 (SURVEY DATA) DESIGN – TITLE SHEET – TITLE SHEET BLOCKS – TRAFFIC DATA BLOCK #2 DESIGN – TITLE SHEET – TITLE SHEET BLOCKS – TRAFFIC DATA BLOCK #3 DESIGN – TITLE SHEET – TITLE SHEET BLOCKS – DESIGN EXCEPTION DESIGN – TITLE SHEET – TITLE SHEET BLOCKS – ROAD TO BE CLOSED DESIGN – TITLE SHEET – TITLE SHEET BLOCKS – NO EXCLUSIONS DESIGN – TITLE SHEET – TITLE SHEET BLOCKS – TRAFFIC DATA BLOCK #4 (RESURFACE AND SAFETY) DESIGN – TITLE SHEET – TITLE SHEET BLOCKS – TRAFFIC DATA BLOCK #4 (RESURFACE AND SAFETY) | |
| | 460 461 462 463 464 | DESIGN – TITLE SHEET – LOCATION MAP – COUNTY MAP DESIGN – TITLE SHEET – LOCATION MAP – ADDITIONAL TEXT - PRELIMINARY DESIGN – TITLE SHEET – LOCATION MAP – ADDITIONAL TEXT - ROW DESIGN – TITLE SHEET – LOCATION MAP – ADDITIONAL TEXT - CONSTRUCTION #1 DESIGN – TITLE SHEET – LOCATION MAP – ADDITIONAL TEXT - CONSTRUCTION #2 | |

James K. Polk Bldg. • 505 Deaderick Street, Suite 1200 • Nashville, TN 37243

Consultant – Preliminary Title Sheet

| | র র র র | 30 32 61 62 280 | DESIGN – SCRATCH – User 1 DESIGN – CENTERLINE – Proposed Text DESIGN – SHEET – Linework DESIGN – SHEET – Corner Text DESIGN – SHEET – Plot Shape |
|-----------|---|---|---|
| Page 10 | N N N | 400 401 402 403 | DESIGN – TITLE SHEET – TITLE SHEET PROPERTIES – TDOT IDENTIFICATION BLOCK DESIGN – TITLE SHEET – TITLE SHEET PROPERTIES – CONSULTANT IDENTIFICATION BLOCK DESIGN – TITLE SHEET – TITLE SHEET PROPERTIES – TEXT DESIGN – TITLE SHEET – TITLE SHEET PROPERTIES – LINE WORK |
| | ম ম | 405 406 | DESIGN – TITLE SHEET – STATE MAP – STATE AND COUNTIES BORDER DESIGN – TITLE SHEET – STATE MAP – COUNTY NAMES |
| | | 410 411 412 413 414 420 421 422 423 424 | DESIGN - TITLE SHEET - SHEET AND INDEX - PRELIMINARY PHASE DESIGN - TITLE SHEET - SHEET AND INDEX - RIGHT-OF-WAY PHASE DESIGN - TITLE SHEET - SHEET AND INDEX - CONSTRUCTION PHASE DESIGN - TITLE SHEET - SHEET AND INDEX - RESURFACING DESIGN - TITLE SHEET - SHEET AND INDEX - RESURFACING AND SAFETY DESIGN - TITLE SHEET - PROJECT LENGTH - ROW DESIGN - TITLE SHEET - PROJECT LENGTH - CONSTRUCTION #1 DESIGN - TITLE SHEET - PROJECT LENGTH - CONSTRUCTION #2 DESIGN - TITLE SHEET - PROJECT LENGTH - RESURFACING (RIDING SURFACE) DESIGN - TITLE SHEET - PROJECT LENGTH - RESURFACING (NON-RIDING SURFACE) |
| | | 425 426 | DESIGN – TITLE SHEET – PROJECT LENGTH – RESURFACING ONLY DESIGN – TITLE SHEET – PROJECT LENGTH – ROW UTILITIES ONLY |
| | | 430 431 432 433 434 435 436 | DESIGN – TITLE SHEET – PROJECT DESCRIPTION – PRELIMINARY DESIGN – TITLE SHEET – PROJECT DESCRIPTION – ROW DESIGN – TITLE SHEET – PROJECT DESCRIPTION – CONSTRUCTION DESIGN – TITLE SHEET – PROJECT DESCRIPTION – CONSTRUCTION #2 DESIGN – TITLE SHEET – PROJECT DESCRIPTION – ROW UTILITIES ONLY DESIGN – TITLE SHEET – PROJECT DESCRIPTION – RESURFACING DESIGN – TITLE SHEET – PROJECT DESCRIPTION – RESURFACING SAFETY |
| | | 440 441 | DESIGN – TITLE SHEET – REVISION TEXT – ROW DESIGN – TITLE SHEET – REVISION TEXT – CONSTRUCTION |
| | K K K K K K K K K K K K K K K K K K K | 450 451 452 453 454 455 455 456 457 | DESIGN – TITLE SHEET – TITLE SHEET BLOCKS – TRAFFIC DATA BLOCK #1 (SURVEY DATA) DESIGN – TITLE SHEET – TITLE SHEET BLOCKS – TRAFFIC DATA BLOCK #2 DESIGN – TITLE SHEET – TITLE SHEET BLOCKS – TRAFFIC DATA BLOCK #3 DESIGN – TITLE SHEET – TITLE SHEET BLOCKS – DESIGN EXCEPTION DESIGN – TITLE SHEET – TITLE SHEET BLOCKS – ROAD TO BE CLOSED DESIGN – TITLE SHEET – TITLE SHEET BLOCKS – NO EXCLUSIONS DESIGN – TITLE SHEET – TITLE SHEET BLOCKS – EXCLUSIONS DESIGN – TITLE SHEET – TITLE SHEET BLOCKS – TRAFFIC DATA BLOCK #4 (RESURFACE AND SAFETY) |
| | | 460 461 462 463 464 | DESIGN – TITLE SHEET – LOCATION MAP – COUNTY MAP DESIGN – TITLE SHEET – LOCATION MAP – ADDITIONAL TEXT - PRELIMINARY DESIGN – TITLE SHEET – LOCATION MAP – ADDITIONAL TEXT - ROW DESIGN – TITLE SHEET – LOCATION MAP – ADDITIONAL TEXT - CONSTRUCTION #1 DESIGN – TITLE SHEET – LOCATION MAP – ADDITIONAL TEXT - CONSTRUCTION #2 |

Consultant - Right-Of-Way Title Sheet

| র র র র | 30 32 61 62 280 | DESIGN – SCRATCH – User 1 DESIGN – CENTERLINE – Proposed Text DESIGN – SHEET – Linework DESIGN – SHEET – Corner Text DESIGN – SHEET – Plot Shape | |
|-------------|--|--|--------|
| র র র | 400 401 402 403 | DESIGN – TITLE SHEET – TITLE SHEET PROPERTIES – TDOT IDENTIFICATION BLOCK Page DESIGN – TITLE SHEET – TITLE SHEET PROPERTIES – CONSULTANT IDENTIFICATION BLOCK DESIGN – TITLE SHEET – TITLE SHEET PROPERTIES – TEXT DESIGN – TITLE SHEET – TITLE SHEET PROPERTIES – LINE WORK | e 11 |
| N N | 405 406 | DESIGN – TITLE SHEET – STATE MAP – STATE AND COUNTIES BORDER DESIGN – TITLE SHEET – STATE MAP – COUNTY NAMES | |
| | 410 411 412 413 414 | DESIGN – TITLE SHEET – SHEET AND INDEX – PRELIMINARY PHASE DESIGN – TITLE SHEET – SHEET AND INDEX – RIGHT-OF-WAY PHASE DESIGN – TITLE SHEET – SHEET AND INDEX – CONSTRUCTION PHASE DESIGN – TITLE SHEET – SHEET AND INDEX – RESURFACING DESIGN – TITLE SHEET – SHEET AND INDEX – RESURFACING AND SAFETY | |
| | 420 421 422 423 424 425 426 | DESIGN – TITLE SHEET – PROJECT LENGTH – ROW DESIGN – TITLE SHEET – PROJECT LENGTH – CONSTRUCTION #1 DESIGN – TITLE SHEET – PROJECT LENGTH – CONSTRUCTION #2 DESIGN – TITLE SHEET – PROJECT LENGTH – RESURFACING (RIDING SURFACE) DESIGN – TITLE SHEET – PROJECT LENGTH – RESURFACING (NON-RIDING SURFACE) DESIGN – TITLE SHEET – PROJECT LENGTH – RESURFACING ONLY DESIGN – TITLE SHEET – PROJECT LENGTH – ROW UTILITIES ONLY | |
| | 430 431 432 433 434 435 436 | DESIGN – TITLE SHEET – PROJECT DESCRIPTION – PRELIMINARY DESIGN – TITLE SHEET – PROJECT DESCRIPTION – ROW DESIGN – TITLE SHEET – PROJECT DESCRIPTION – CONSTRUCTION DESIGN – TITLE SHEET – PROJECT DESCRIPTION – CONSTRUCTION #2 DESIGN – TITLE SHEET – PROJECT DESCRIPTION – ROW UTILITIES ONLY DESIGN – TITLE SHEET – PROJECT DESCRIPTION – RESURFACING DESIGN – TITLE SHEET – PROJECT DESCRIPTION – RESURFACING DESIGN – TITLE SHEET – PROJECT DESCRIPTION – RESURFACING | |
| | 440 441 | DESIGN – TITLE SHEET – REVISION TEXT – ROW DESIGN – TITLE SHEET – REVISION TEXT – CONSTRUCTION | |
| | 450 451 452 453 454 455 456 457 460 461 462 463 | DESIGN - TITLE SHEET - TITLE SHEET BLOCKS - TRAFFIC DATA BLOCK #1 (SURVEY DATA) DESIGN - TITLE SHEET - TITLE SHEET BLOCKS - TRAFFIC DATA BLOCK #2 DESIGN - TITLE SHEET - TITLE SHEET BLOCKS - TRAFFIC DATA BLOCK #3 DESIGN - TITLE SHEET - TITLE SHEET BLOCKS - DESIGN EXCEPTION DESIGN - TITLE SHEET - TITLE SHEET BLOCKS - ROAD TO BE CLOSED DESIGN - TITLE SHEET - TITLE SHEET BLOCKS - NO EXCLUSIONS DESIGN - TITLE SHEET - TITLE SHEET BLOCKS - TRAFFIC DATA BLOCK #4 (RESURFACE AND SAFETY) DESIGN - TITLE SHEET - TITLE SHEET BLOCKS - TRAFFIC DATA BLOCK #4 (RESURFACE AND SAFETY) DESIGN - TITLE SHEET - LOCATION MAP - COUNTY MAP DESIGN - TITLE SHEET - LOCATION MAP - ADDITIONAL TEXT - PRELIMINARY DESIGN - TITLE SHEET - LOCATION MAP - ADDITIONAL TEXT - ROW DESIGN - TITLE SHEET - LOCATION MAP - ADDITIONAL TEXT - CONSTRUCTION #1 | |
| | 464 | DESIGN – TITLE SHEET – LOCATION MAP – ADDITIONAL TEXT - CONSTRUCTION #2 | |

Email: <u>TDOT.CADDSupport@tn.gov</u> • Website: <u>CADD Support</u>

Consultant – Construction Title Sheet

| | র <u>র</u> র র | 30 32 61 62 280 | DESIGN – SCRATCH – User 1 DESIGN – CENTERLINE – Proposed Text DESIGN – SHEET – Linework DESIGN – SHEET – Corner Text DESIGN – SHEET – Plot Shape |
|-----------|--|---|--|
| Page 12 | <u>ସ</u> ସ ସ | 400 401 402 403 | DESIGN – TITLE SHEET – TITLE SHEET PROPERTIES – TDOT IDENTIFICATION BLOCK DESIGN – TITLE SHEET – TITLE SHEET PROPERTIES – CONSULTANT IDENTIFICATION BLOCK DESIGN – TITLE SHEET – TITLE SHEET PROPERTIES – TEXT DESIGN – TITLE SHEET – TITLE SHEET PROPERTIES – LINE WORK |
| | N N | 405 406 | DESIGN – TITLE SHEET – STATE MAP – STATE AND COUNTIES BORDER DESIGN – TITLE SHEET – STATE MAP – COUNTY NAMES |
| | | 410 411 412 413 414 | DESIGN – TITLE SHEET – SHEET AND INDEX – PRELIMINARY PHASE DESIGN – TITLE SHEET – SHEET AND INDEX – RIGHT-OF-WAY PHASE DESIGN – TITLE SHEET – SHEET AND INDEX – CONSTRUCTION PHASE DESIGN – TITLE SHEET – SHEET AND INDEX – RESURFACING DESIGN – TITLE SHEET – SHEET AND INDEX – RESURFACING AND SAFETY |
| | | 420 421 422 423 424 425 426 | DESIGN – TITLE SHEET – PROJECT LENGTH – ROW DESIGN – TITLE SHEET – PROJECT LENGTH – CONSTRUCTION #1 DESIGN – TITLE SHEET – PROJECT LENGTH – CONSTRUCTION #2 DESIGN – TITLE SHEET – PROJECT LENGTH – RESURFACING (RIDING SURFACE) DESIGN – TITLE SHEET – PROJECT LENGTH – RESURFACING (NON-RIDING SURFACE) DESIGN – TITLE SHEET – PROJECT LENGTH – RESURFACING ONLY DESIGN – TITLE SHEET – PROJECT LENGTH – ROW UTILITIES ONLY |
| | | 430 431 432 433 434 435 436 | DESIGN – TITLE SHEET – PROJECT DESCRIPTION – PRELIMINARY DESIGN – TITLE SHEET – PROJECT DESCRIPTION – ROW DESIGN – TITLE SHEET – PROJECT DESCRIPTION – CONSTRUCTION DESIGN – TITLE SHEET – PROJECT DESCRIPTION – CONSTRUCTION #2 DESIGN – TITLE SHEET – PROJECT DESCRIPTION – ROW UTILITIES ONLY DESIGN – TITLE SHEET – PROJECT DESCRIPTION – RESURFACING DESIGN – TITLE SHEET – PROJECT DESCRIPTION – RESURFACING DESIGN – TITLE SHEET – PROJECT DESCRIPTION – RESURFACING SAFETY |
| | | 440 441 | DESIGN – TITLE SHEET – REVISION TEXT – ROW DESIGN – TITLE SHEET – REVISION TEXT – CONSTRUCTION |
| | 88888 8888 888 8 8 8 8 8 8 8 8 8 8 8 8 | 450 451 452 453 454 455 455 456 457 | DESIGN – TITLE SHEET – TITLE SHEET BLOCKS – TRAFFIC DATA BLOCK #1 (SURVEY DATA) DESIGN – TITLE SHEET – TITLE SHEET BLOCKS – TRAFFIC DATA BLOCK #2 DESIGN – TITLE SHEET – TITLE SHEET BLOCKS – TRAFFIC DATA BLOCK #3 DESIGN – TITLE SHEET – TITLE SHEET BLOCKS – DESIGN EXCEPTION DESIGN – TITLE SHEET – TITLE SHEET BLOCKS – NO BE CLOSED DESIGN – TITLE SHEET – TITLE SHEET BLOCKS – NO EXCLUSIONS DESIGN – TITLE SHEET – TITLE SHEET BLOCKS – TRAFFIC DATA BLOCK #4 (RESURFACE AND SAFETY) |
| | | 460 461 462 463 464 | DESIGN – TITLE SHEET – LOCATION MAP – COUNTY MAP DESIGN – TITLE SHEET – LOCATION MAP – ADDITIONAL TEXT - PRELIMINARY DESIGN – TITLE SHEET – LOCATION MAP – ADDITIONAL TEXT - ROW DESIGN – TITLE SHEET – LOCATION MAP – ADDITIONAL TEXT - CONSTRUCTION #1 DESIGN – TITLE SHEET – LOCATION MAP – ADDITIONAL TEXT - CONSTRUCTION #2 |

Consultant - Construction #2 Title Sheet

| র র র র র | 30 32 61 62 280 | DESIGN – SCRATCH – User 1 DESIGN – CENTERLINE – Proposed Text DESIGN – SHEET – Linework DESIGN – SHEET – Corner Text DESIGN – SHEET – Plot Shape | |
|-----------------|---|---|--|
| N N N | 400 401 402 403 | DESIGN – TITLE SHEET – TITLE SHEET PROPERTIES – TDOT IDENTIFICATION BLOCK DESIGN – TITLE SHEET – TITLE SHEET PROPERTIES – CONSULTANT IDENTIFICATION BLOCK DESIGN – TITLE SHEET – TITLE SHEET PROPERTIES – TEXT DESIGN – TITLE SHEET – TITLE SHEET PROPERTIES – LINE WORK | |
| ম | 405 406 | DESIGN – TITLE SHEET – STATE MAP – STATE AND COUNTIES BORDER DESIGN – TITLE SHEET – STATE MAP – COUNTY NAMES | |
| | 410 411 412 413 414 | DESIGN – TITLE SHEET – SHEET AND INDEX – PRELIMINARY PHASE DESIGN – TITLE SHEET – SHEET AND INDEX – RIGHT-OF-WAY PHASE DESIGN – TITLE SHEET – SHEET AND INDEX – CONSTRUCTION PHASE DESIGN – TITLE SHEET – SHEET AND INDEX – RESURFACING DESIGN – TITLE SHEET – SHEET AND INDEX – RESURFACING AND SAFETY | |
| | 420 421 422 423 424 425 426 | DESIGN – TITLE SHEET – PROJECT LENGTH – ROW DESIGN – TITLE SHEET – PROJECT LENGTH – CONSTRUCTION #1 DESIGN – TITLE SHEET – PROJECT LENGTH – CONSTRUCTION #2 DESIGN – TITLE SHEET – PROJECT LENGTH – RESURFACING (RIDING SURFACE) DESIGN – TITLE SHEET – PROJECT LENGTH – RESURFACING (NON-RIDING SURFACE) DESIGN – TITLE SHEET – PROJECT LENGTH – RESURFACING ONLY DESIGN – TITLE SHEET – PROJECT LENGTH – ROW UTILITIES ONLY | |
| | 430 431 432 433 434 435 436 | DESIGN – TITLE SHEET – PROJECT DESCRIPTION – PRELIMINARY DESIGN – TITLE SHEET – PROJECT DESCRIPTION – ROW DESIGN – TITLE SHEET – PROJECT DESCRIPTION – CONSTRUCTION DESIGN – TITLE SHEET – PROJECT DESCRIPTION – CONSTRUCTION #2 DESIGN – TITLE SHEET – PROJECT DESCRIPTION – ROW UTILITIES ONLY DESIGN – TITLE SHEET – PROJECT DESCRIPTION – RESURFACING DESIGN – TITLE SHEET – PROJECT DESCRIPTION – RESURFACING | |
| | 440 441 | DESIGN – TITLE SHEET – REVISION TEXT – ROW DESIGN – TITLE SHEET – REVISION TEXT – CONSTRUCTION | |
| | 450 451 452 453 454 455 456 457 460 461 462 | DESIGN - TITLE SHEET - TITLE SHEET BLOCKS - TRAFFIC DATA BLOCK #1 (SURVEY DATA) DESIGN - TITLE SHEET - TITLE SHEET BLOCKS - TRAFFIC DATA BLOCK #2 DESIGN - TITLE SHEET - TITLE SHEET BLOCKS - TRAFFIC DATA BLOCK #3 DESIGN - TITLE SHEET - TITLE SHEET BLOCKS - DESIGN EXCEPTION DESIGN - TITLE SHEET - TITLE SHEET BLOCKS - ROAD TO BE CLOSED DESIGN - TITLE SHEET - TITLE SHEET BLOCKS - NO EXCLUSIONS DESIGN - TITLE SHEET - TITLE SHEET BLOCKS - EXCLUSIONS DESIGN - TITLE SHEET - TITLE SHEET BLOCKS - TRAFFIC DATA BLOCK #4 (RESURFACE AND SAFETY) DESIGN - TITLE SHEET - LOCATION MAP - ADDITIONAL TEXT - PRELIMINARY DESIGN - TITLE SHEET - LOCATION MAP - ADDITIONAL TEXT - ROW | |
| | 463 464 | DESIGN – TITLE SHEET – LOCATION MAP – ADDITIONAL TEXT - CONSTRUCTION #1 DESIGN – TITLE SHEET – LOCATION MAP – ADDITIONAL TEXT - CONSTRUCTION #2 | |

Resurfacing Title Sheet

| | N N N N N | 30 32 61 62 280 | DESIGN – SCRATCH – User 1 DESIGN – CENTERLINE – Proposed Text DESIGN – SHEET – Linework DESIGN – SHEET – Corner Text DESIGN – SHEET – Plot Shape |
|-----------|-----------------------|---|--|
| Page 14 | 因 囚 囚 | 400 401 402 403 | DESIGN – TITLE SHEET – TITLE SHEET PROPERTIES – TDOT IDENTIFICATION BLOCK DESIGN – TITLE SHEET – TITLE SHEET PROPERTIES – CONSULTANT IDENTIFICATION BLOCK DESIGN – TITLE SHEET – TITLE SHEET PROPERTIES – TEXT DESIGN – TITLE SHEET – TITLE SHEET PROPERTIES – LINE WORK |
| | N N | 405 406 | DESIGN – TITLE SHEET – STATE MAP – STATE AND COUNTIES BORDER DESIGN – TITLE SHEET – STATE MAP – COUNTY NAMES |
| | | 410 411 412 413 414 420 421 422 423 424 425 426 430 | DESIGN - TITLE SHEET - SHEET AND INDEX - PRELIMINARY PHASE DESIGN - TITLE SHEET - SHEET AND INDEX - RIGHT-OF-WAY PHASE DESIGN - TITLE SHEET - SHEET AND INDEX - CONSTRUCTION PHASE DESIGN - TITLE SHEET - SHEET AND INDEX - RESURFACING DESIGN - TITLE SHEET - SHEET AND INDEX - RESURFACING AND SAFETY DESIGN - TITLE SHEET - PROJECT LENGTH - ROW DESIGN - TITLE SHEET - PROJECT LENGTH - CONSTRUCTION #1 DESIGN - TITLE SHEET - PROJECT LENGTH - CONSTRUCTION #2 DESIGN - TITLE SHEET - PROJECT LENGTH - RESURFACING (RIDING SURFACE) DESIGN - TITLE SHEET - PROJECT LENGTH - RESURFACING (NON-RIDING SURFACE) DESIGN - TITLE SHEET - PROJECT LENGTH - RESURFACING (NON-RIDING SURFACE) DESIGN - TITLE SHEET - PROJECT LENGTH - RESURFACING ONLY DESIGN - TITLE SHEET - PROJECT LENGTH - ROW UTILITIES ONLY DESIGN - TITLE SHEET - PROJECT DESCRIPTION - PRELIMINARY |
| | | 431 432 433 434 435 436 440 | DESIGN – TITLE SHEET – PROJECT DESCRIPTION – ROW DESIGN – TITLE SHEET – PROJECT DESCRIPTION – CONSTRUCTION DESIGN – TITLE SHEET – PROJECT DESCRIPTION – CONSTRUCTION #2 DESIGN – TITLE SHEET – PROJECT DESCRIPTION – ROW UTILITIES ONLY DESIGN – TITLE SHEET – PROJECT DESCRIPTION – RESURFACING DESIGN – TITLE SHEET – PROJECT DESCRIPTION – RESURFACING SAFETY DESIGN – TITLE SHEET – REVISION TEXT – ROW |
| | | 440 441 450 451 452 453 454 455 455 456 457 460 | DESIGN – TITLE SHEET – REVISION TEXT – ROW DESIGN – TITLE SHEET – REVISION TEXT – CONSTRUCTION DESIGN – TITLE SHEET – TITLE SHEET BLOCKS – TRAFFIC DATA BLOCK #1 (SURVEY DATA) DESIGN – TITLE SHEET – TITLE SHEET BLOCKS – TRAFFIC DATA BLOCK #2 DESIGN – TITLE SHEET – TITLE SHEET BLOCKS – TRAFFIC DATA BLOCK #3 DESIGN – TITLE SHEET – TITLE SHEET BLOCKS – DESIGN EXCEPTION DESIGN – TITLE SHEET – TITLE SHEET BLOCKS – ROAD TO BE CLOSED DESIGN – TITLE SHEET – TITLE SHEET BLOCKS – NO EXCLUSIONS DESIGN – TITLE SHEET – TITLE SHEET BLOCKS – ROADTO BE CLOSED DESIGN – TITLE SHEET – TITLE SHEET BLOCKS – NO EXCLUSIONS DESIGN – TITLE SHEET – TITLE SHEET BLOCKS – TRAFFIC DATA BLOCK #4 (RESURFACE AND SAFETY) DESIGN – TITLE SHEET – LOCATION MAP – COUNTY MAP |
| | | 461 462 463 464 | DESIGN – TITLE SHEET – LOCATION MAP – ADDITIONAL TEXT - PRELIMINARY DESIGN – TITLE SHEET – LOCATION MAP – ADDITIONAL TEXT - ROW DESIGN – TITLE SHEET – LOCATION MAP – ADDITIONAL TEXT - CONSTRUCTION #1 DESIGN – TITLE SHEET – LOCATION MAP – ADDITIONAL TEXT - CONSTRUCTION #2 |

Resurface and Safety Title Sheet

| র র র র | 30 32 61 62 280 | DESIGN – SCRATCH – User 1 DESIGN – CENTERLINE – Proposed Text DESIGN – SHEET – Linework DESIGN – SHEET – Corner Text DESIGN – SHEET – Plot Shape | |
|--|---|---|----|
| <u> </u> | 400 401 402 403 | DESIGN - TITLE SHEET - TITLE SHEET PROPERTIES - TDOT IDENTIFICATION BLOCKPage DESIGN - TITLE SHEET - TITLE SHEET PROPERTIES - CONSULTANT IDENTIFICATION BLOCKDESIGN - TITLE SHEET - TITLE SHEET PROPERTIES - TEXTDESIGN - TITLE SHEET - TITLE SHEET PROPERTIES - LINE WORKDESIGN - TITLE SHEET - TITLE SHEET PROPERTIES - LINE WORK | 15 |
| $\overline{\mathbf{N}}$ | 405 406 | DESIGN – TITLE SHEET – STATE MAP – STATE AND COUNTIES BORDER DESIGN – TITLE SHEET – STATE MAP – COUNTY NAMES | |
| | 410 411 412 413 414 | DESIGN – TITLE SHEET – SHEET AND INDEX – PRELIMINARY PHASE DESIGN – TITLE SHEET – SHEET AND INDEX – RIGHT-OF-WAY PHASE DESIGN – TITLE SHEET – SHEET AND INDEX – CONSTRUCTION PHASE DESIGN – TITLE SHEET – SHEET AND INDEX – RESURFACING DESIGN – TITLE SHEET – SHEET AND INDEX – RESURFACING AND SAFETY | |
| 0 0 1 1 1 1 1 1 1 1 1 1 1 1 1 1 1 1 1 1 | 420 421 422 423 424 425 426 | DESIGN – TITLE SHEET – PROJECT LENGTH – ROW DESIGN – TITLE SHEET – PROJECT LENGTH – CONSTRUCTION #1 DESIGN – TITLE SHEET – PROJECT LENGTH – CONSTRUCTION #2 DESIGN – TITLE SHEET – PROJECT LENGTH – RESURFACING (RIDING SURFACE) DESIGN – TITLE SHEET – PROJECT LENGTH – RESURFACING (NON-RIDING SURFACE) DESIGN – TITLE SHEET – PROJECT LENGTH – RESURFACING ONLY DESIGN – TITLE SHEET – PROJECT LENGTH – ROW UTILITIES ONLY | |
| | 430 431 432 433 434 435 436 | DESIGN – TITLE SHEET – PROJECT DESCRIPTION – PRELIMINARY DESIGN – TITLE SHEET – PROJECT DESCRIPTION – ROW DESIGN – TITLE SHEET – PROJECT DESCRIPTION – CONSTRUCTION DESIGN – TITLE SHEET – PROJECT DESCRIPTION – CONSTRUCTION #2 DESIGN – TITLE SHEET – PROJECT DESCRIPTION – ROW UTILITIES ONLY DESIGN – TITLE SHEET – PROJECT DESCRIPTION – RESURFACING DESIGN – TITLE SHEET – PROJECT DESCRIPTION – RESURFACING | |
| | 440 441 | DESIGN – TITLE SHEET – REVISION TEXT – ROW DESIGN – TITLE SHEET – REVISION TEXT – CONSTRUCTION | |
| X X X X X X X X X X X X X X X X X X X | 450 451 452 453 454 455 456 457 460 | DESIGN – TITLE SHEET – TITLE SHEET BLOCKS – TRAFFIC DATA BLOCK #1 (SURVEY DATA) DESIGN – TITLE SHEET – TITLE SHEET BLOCKS – TRAFFIC DATA BLOCK #2 DESIGN – TITLE SHEET – TITLE SHEET BLOCKS – TRAFFIC DATA BLOCK #3 DESIGN – TITLE SHEET – TITLE SHEET BLOCKS – DESIGN EXCEPTION DESIGN – TITLE SHEET – TITLE SHEET BLOCKS – NO EXCLUSIONS DESIGN – TITLE SHEET – TITLE SHEET BLOCKS – NO EXCLUSIONS DESIGN – TITLE SHEET – TITLE SHEET BLOCKS – TRAFFIC DATA BLOCK #4 (RESURFACE AND SAFETY) DESIGN – TITLE SHEET – TITLE SHEET BLOCKS – COUNTY MAP | |
| | 461 462 463 464 | DESIGN – TITLE SHEET – LOCATION MAP – ADDITIONAL TEXT - PRELIMINARY DESIGN – TITLE SHEET – LOCATION MAP – ADDITIONAL TEXT - ROW DESIGN – TITLE SHEET – LOCATION MAP – ADDITIONAL TEXT - CONSTRUCTION #1 DESIGN – TITLE SHEET – LOCATION MAP – ADDITIONAL TEXT - CONSTRUCTION #2 | |

ROW Utilities Only Title Sheet

| | Now ounded only file once | | |
|-----------|---|---|---|
| | র র র র র র | 30 32 61 62 280 | DESIGN – SCRATCH – User 1 DESIGN – CENTERLINE – Proposed Text DESIGN – SHEET – Linework DESIGN – SHEET – Corner Text DESIGN – SHEET – Plot Shape |
| Page 16 | 因 口 囚 | 400 401 402 403 | DESIGN – TITLE SHEET – TITLE SHEET PROPERTIES – TDOT IDENTIFICATION BLOCK DESIGN – TITLE SHEET – TITLE SHEET PROPERTIES – CONSULTANT IDENTIFICATION BLOCK DESIGN – TITLE SHEET – TITLE SHEET PROPERTIES – TEXT DESIGN – TITLE SHEET – TITLE SHEET PROPERTIES – LINE WORK |
| | ম | 405 406 | DESIGN – TITLE SHEET – STATE MAP – STATE AND COUNTIES BORDER DESIGN – TITLE SHEET – STATE MAP – COUNTY NAMES |
| | | 410 411 412 413 414 | DESIGN – TITLE SHEET – SHEET AND INDEX – PRELIMINARY PHASE DESIGN – TITLE SHEET – SHEET AND INDEX – RIGHT-OF-WAY PHASE DESIGN – TITLE SHEET – SHEET AND INDEX – CONSTRUCTION PHASE DESIGN – TITLE SHEET – SHEET AND INDEX – RESURFACING DESIGN – TITLE SHEET – SHEET AND INDEX – RESURFACING AND SAFETY |
| | | 420 421 422 423 424 425 426 | DESIGN – TITLE SHEET – PROJECT LENGTH – ROW DESIGN – TITLE SHEET – PROJECT LENGTH – CONSTRUCTION #1 DESIGN – TITLE SHEET – PROJECT LENGTH – CONSTRUCTION #2 DESIGN – TITLE SHEET – PROJECT LENGTH – RESURFACING (RIDING SURFACE) DESIGN – TITLE SHEET – PROJECT LENGTH – RESURFACING (NON-RIDING SURFACE) DESIGN – TITLE SHEET – PROJECT LENGTH – RESURFACING ONLY DESIGN – TITLE SHEET – PROJECT LENGTH – ROW UTILITIES ONLY |
| | | 430 431 432 433 434 435 436 | DESIGN – TITLE SHEET – PROJECT DESCRIPTION – PRELIMINARY DESIGN – TITLE SHEET – PROJECT DESCRIPTION – ROW DESIGN – TITLE SHEET – PROJECT DESCRIPTION – CONSTRUCTION DESIGN – TITLE SHEET – PROJECT DESCRIPTION – CONSTRUCTION #2 DESIGN – TITLE SHEET – PROJECT DESCRIPTION – ROW UTILITIES ONLY DESIGN – TITLE SHEET – PROJECT DESCRIPTION – RESURFACING DESIGN – TITLE SHEET – PROJECT DESCRIPTION – RESURFACING SIGN – TITLE SHEET – PROJECT DESCRIPTION – RESURFACING |
| | | 440 441 | DESIGN – TITLE SHEET – REVISION TEXT – ROW DESIGN – TITLE SHEET – REVISION TEXT – CONSTRUCTION |
| | 3 4 5 5< | 450 451 452 453 454 455 456 457 | DESIGN – TITLE SHEET – TITLE SHEET BLOCKS – TRAFFIC DATA BLOCK #1 (SURVEY DATA) DESIGN – TITLE SHEET – TITLE SHEET BLOCKS – TRAFFIC DATA BLOCK #2 DESIGN – TITLE SHEET – TITLE SHEET BLOCKS – TRAFFIC DATA BLOCK #3 DESIGN – TITLE SHEET – TITLE SHEET BLOCKS – DESIGN EXCEPTION DESIGN – TITLE SHEET – TITLE SHEET BLOCKS – ROAD TO BE CLOSED DESIGN – TITLE SHEET – TITLE SHEET BLOCKS – NO EXCLUSIONS DESIGN – TITLE SHEET – TITLE SHEET BLOCKS – EXCLUSIONS DESIGN – TITLE SHEET – TITLE SHEET BLOCKS – TRAFFIC DATA BLOCK #4 (RESURFACE AND SAFETY) |
| | | 460 461 462 463 464 | DESIGN – TITLE SHEET – LOCATION MAP – COUNTY MAP DESIGN – TITLE SHEET – LOCATION MAP – ADDITIONAL TEXT - PRELIMINARY DESIGN – TITLE SHEET – LOCATION MAP – ADDITIONAL TEXT - ROW DESIGN – TITLE SHEET – LOCATION MAP – ADDITIONAL TEXT - CONSTRUCTION #1 DESIGN – TITLE SHEET – LOCATION MAP – ADDITIONAL TEXT - CONSTRUCTION #2 |

James K. Polk Bldg. • 505 Deaderick Street, Suite 1200 • Nashville, TN 37243

Other Mapping files

T.D.O.T. Planning Division Maps:

City and Planimetric Maps at scale 1" = 1000' or 1" = 2000'

Many city and county maps are available in PDF format on T.D.O.T. website at

City Maps

County Maps

Consultants can request Planning Division map files from the T.D.O.T. website at <u>https://www.tn.gov/tdot/driver-how-do-i/look-at-or-order-state-maps/maps/map-ordering.html</u>

Using City and Planimetric Maps or Other Non-NAD83 Maps

- 1. Open the mapping DGN file Use **Coborder.dgn** if there is no DGN for the CIT.
- 2. If needed, attach the CIT raster file with **Raster Manager**. Click **off** the option to **Place Interactively**.
- 3. Draw a box the size required for the map area.
 Box size = Inches Plotted times the map scale
 Example: 10" (plotted) x 1000' (city map and planimetric scale) = 10000' box.
- 4. Set the view attributes to Line Weights on, Data Fields off, Fill on.
- 5. Place a fence around the box.
- 6. Use MicroStation Print to create a JPG file. Go to **File > Print**.

Attach the Tdotjpeg.pltcfg plotter driver. Go to File > Select Bentley Driver

Page | 17

| | 📕 Print (Tdotjpeg.pltcfg) |
|-----------|--|
| | File Settings PenTable |
| | |
| | General Settings |
| Page 19 | Area: Fence Rasterized |
| Page 18 | View: View 1 |
| | Color: Monochrome Copies: 1 |
| | Pen table: TdotPlot.tbl |
| | Printer and Paper Size |
| | Bentley driver • 9 |
| | Paper: Letter |
| | Usable area: 8.5 x 11 in. |
| | Portrait Create plot file Show design in preview |
| | Print Scale and Position |
| | Scale: 3.935287 9 1 in. (paper) to 3.935287 ' (design) |
| | Size: 8.500 8.085 in. H Maximize Rotation: None - |
| | <u>O</u> rigin: 0.000 in. Auto- <u>c</u> enter |
| | |

Go to **File > Print** (first icon) and save the JPG file to the project folder.

In a Design Division Title Sheet DGN file:

- 7. Draw the map box in your title sheet DGN file (use same size as used to create the JPG file).
- In MicroStation go to File > Raster Manager. In the Raster Manager dialog box, go to File > Attach and select the map JPG file. Click on the options to Place Interactively. Select OK and pick two diagonal corners of the map box.